

**+NOTICE!!**

**These documents have been scanned!**

**Do not place un-scanned documents beneath this notice!**

**Do not remove this notice from this file!**

GPO Jacket No. 560-102  
Print Order 61549  
Rise Business Services, LLC  
Job=AZ15 1/8/2020




Box Number= AZ15283



Claim Begin-End: AMC457090-AMC457114

**1 Initial Receipt**



AZ15283-18

AMC458525-AMC458783

**United States Department of the Interior**  
**Bureau of Land Management**  
 DIV OF LANDS, MINRLS & ENERGY  
 ONE N CENTRAL AVE  
 PHOENIX, AZ 85004 -4427  
 Phone: 602-417-9200

Receipt	
No:	4569948

<b>Transaction #:</b> 4691364	
<b>Date of Transaction:</b> 09/26/2019	
<b>CUSTOMER:</b>	
BRIAN CULLEN 36116 N 367TH AVE WICKENBURG, AZ 85390 US	

ENTERED

OCT 08 2019

By: Rfm

LINE #	QTY	DESCRIPTION	REMARKS	UNIT PRICE	TOTAL
1	25.00	LOCATABLE MINERALS / MINING CLAIMS- NEW, UNADJUD, ONE OR MORE AUTH NOS / NEW MINING CLAIM PROCESSING FEE <b>CASES:</b> AMC457090/\$20.00, AMC457091/\$20.00, AMC457092/\$20.00, AMC457093/\$20.00, AMC457094/\$20.00, AMC457095/\$20.00, AMC457096/\$20.00, AMC457097/\$20.00, AMC457098/\$20.00, AMC457099/\$20.00, AMC457100/\$20.00, AMC457101/\$20.00, AMC457102/\$20.00, AMC457103/\$20.00, AMC457104/\$20.00, AMC457105/\$20.00, AMC457106/\$20.00, AMC457107/\$20.00, AMC457108/\$20.00, AMC457109/\$20.00, AMC457110/\$20.00, AMC457111/\$20.00, AMC457112/\$20.00, AMC457113/\$20.00, AMC457114/\$20.00		- n/a -	500.00
2	25.00	LOCATABLE MINERALS / MINING CLAIMS- NEW, UNADJUD, ONE OR MORE AUTH NOS / NEW MINING CLAIMS LOCATION FEE <b>CASES:</b> AMC457090/\$40.00, AMC457091/\$40.00, AMC457092/\$40.00, AMC457093/\$40.00, AMC457094/\$40.00, AMC457095/\$40.00, AMC457096/\$40.00, AMC457097/\$40.00, AMC457098/\$40.00, AMC457099/\$40.00, AMC457100/\$40.00, AMC457101/\$40.00, AMC457102/\$40.00, AMC457103/\$40.00, AMC457104/\$40.00, AMC457105/\$40.00, AMC457106/\$40.00, AMC457107/\$40.00, AMC457108/\$40.00, AMC457109/\$40.00,		- n/a -	1000.00

		AMC457110/\$40.00, AMC457111/\$40.00, AMC457112/\$40.00, AMC457113/\$40.00, AMC457114/\$40.00			
3	25.00	LOCATABLE MINERALS / MINING CLAIMS- NEW, UNADJUD, ONE OR MORE AUTH NOS / NEW MINING CLAIMS MAINTENANCE FEE CASES: AMC457090/\$165.00, AMC457091/\$165.00, AMC457092/\$165.00, AMC457093/\$165.00, AMC457094/\$165.00, AMC457095/\$165.00, AMC457096/\$165.00, AMC457097/\$165.00, AMC457098/\$165.00, AMC457099/\$165.00, AMC457100/\$165.00, AMC457101/\$165.00, AMC457102/\$165.00, AMC457103/\$165.00, AMC457104/\$165.00, AMC457105/\$165.00, AMC457106/\$165.00, AMC457107/\$165.00, AMC457108/\$165.00, AMC457109/\$165.00, AMC457110/\$165.00, AMC457111/\$165.00, AMC457112/\$165.00, AMC457113/\$165.00, AMC457114/\$165.00		- n/a -	4125.00
<b>TOTAL:</b>				<b>\$5,625.00</b>	

PAYMENT INFORMATION			
1	AMOUNT:	5625.00	POSTMARKED: N/A
	TYPE:	CHECK	RECEIVED: 09/25/2019
	CHECK NO:	987691251	
	NAME:	CULLEN, BRIAN 36116 N 367TH AVE WICKENBURG AZ 85390 US	

REMARKS

This receipt was generated by the automated BLM Collections and Billing System and is a paper representation of a portion of the official electronic record contained therein.

**NOTICE!!**

**These documents have been scanned!**

**Do not place un-scanned documents beneath this notice!**

**Do not remove this notice from this file!**

GPO Jacket No. 560-102  
Print Order 61549  
Rise Business Services, LLC  
Job=AZ15 1/8/2020



Box Number= AZ15283



Claim Begin-End: AMC457090-AMC457114

**2 Correspondence**



AZ15283-18

AMC458525-AMC458783

**NO  
DOCUMENTS  
FOUND**

NO DOCUMENTS FOUND  
NO DOCUMENTS FOUND

**NOTICE!!**

**These documents have been scanned!**

**Do not place un-scanned documents beneath this notice!**

**Do not remove this notice from this file!**

GPO Jacket No. 560-102  
Print Order 61549  
Rise Business Services, LLC  
Job=AZ15 1/8/2020



Box Number= AZ15283



Claim Begin-End: AMC457090-AMC457114

**3 Transfers**



AZ15283-18

AMC458525-AMC458783

**NO  
DOCUMENTS  
FOUND**

NO DOCUMENTS FOUND  
NO DOCUMENTS FOUND

**NOTICE!!**

**These documents have been scanned!**

**Do not place un-scanned documents beneath this notice!**

**Do not remove this notice from this file!**

GPO Jacket No. 560-102  
Print Order 61549  
Rise Business Services, LLC  
Job=AZ15 1/8/2020



Box Number= AZ15283



Claim Begin-End: AMC457090-AMC457114

**4 Annual Filings**



AZ15283-18

AMC458525-AMC458783

**NO  
DOCUMENTS  
FOUND**

NO DOCUMENTS FOUND  
NO DOCUMENTS FOUND

**NOTICE!!**

**These documents have been scanned!**

**Do not place un-scanned documents beneath this notice!**

**Do not remove this notice from this file!**

GPO Jacket No. 560-102  
Print Order 61549  
Rise Business Services, LLC  
Job=AZ15 1/8/2020



Box Number= AZ15283



Claim Begin-End: AMC457090-AMC457114

**5 Miscellaneous**



AZ15283-18

AMC458525-AMC458783

**NO  
DOCUMENTS  
FOUND**

NO DOCUMENTS FOUND  
NO DOCUMENTS FOUND

**NOTICE!!**

**These documents have been scanned!**

**Do not place un-scanned documents beneath this notice!**

**Do not remove this notice from this file!**

GPO Jacket No. 560-102  
Print Order 61549  
Rise Business Services, LLC  
Job=AZ15 1/8/2020



Box Number= AZ15283



Claim Begin-End: AMC457090-AMC457114

**6 Location Notices-Amendments and Supporting Documents**



AZ15283-18

AMC458525-AMC458783

**MINING CLAIM STATUS REPORT**

Data Entered: 10/8/19 RAM

MTP Checked By: 10/8/19 RAM  
GEO Checked By: 10/8/19 RAM

LEAD SERIAL NUMBER: AMC 457090 thru AMC 457114

**NUMBER OF CLAIMS & TYPE:**

2 LODE  
23 ~~25~~ PLACER  
ASSOCIATION PLACER  
MILL SITE  
TUNNEL SITE

**CHARGES:**

Processing Fee @ \$20 = \$ 500  
Location Fee @ \$40 = \$ 1,000  
Maintenance Fee @ \$165 = \$ 4,125  
Add'l Maint Fee for Assoc Placer = \$ \_\_\_\_\_  
**SUBTOTAL** \$ \_\_\_\_\_  
Other Fees \$ \_\_\_\_\_  
Other Fees \$ \_\_\_\_\_  
**TOTAL** \$ 5,625

TOTAL ACREAGE: \_\_\_\_\_ Per Claim  
(Placer Only)

NUMBER OF LOCATORS: \_\_\_\_\_

DOCUMENTS RECEIVED VIA: Over-the-Counter [ ] Mail  **TIMELY FILED:** Yes  No [ ]

LEGAL DESCRIPTION: T 6W R 6W SEC 34-36, 23, 26  
T \_\_\_\_\_ R \_\_\_\_\_ SEC \_\_\_\_\_  
T \_\_\_\_\_ R \_\_\_\_\_ SEC \_\_\_\_\_  
T \_\_\_\_\_ R \_\_\_\_\_ SEC \_\_\_\_\_  
T \_\_\_\_\_ R \_\_\_\_\_ SEC \_\_\_\_\_

BLM [ ] FOREST SERVICE [ ] \_\_\_\_\_ SUBJ TO PL 359: Yes [ ] No [ ]  
WILDERNESS AREA [ ] \_\_\_\_\_

SPLIT ESTATE: N/A [ ] SX [ ] PX [ ] OTHER [ ] \_\_\_\_\_  
SRHA [ ] Was proper Notice filed if located on SHRA Land? Yes [ ] No [ ]

**RECONVEYED MINERALS ON BLM LAND REQUIRE OPENING ORDER FROM 1944 TO 1993:**

Open to Entry On \_\_\_\_\_ N/A [ ]

COMMENTS/STATUS: VOID [ ] PARTIALLY VOID [ ] PVT MINERALS [ ] WITHDRAWN LANDS [ ]  
OTHER [ ] \_\_\_\_\_

AMC 457090

[ ] Claimant acknowledges that portions of the following claim(s) site(s) may be void or voidable.

Printed Name of Claimant \_\_\_\_\_ Signature of Claimant \_\_\_\_\_

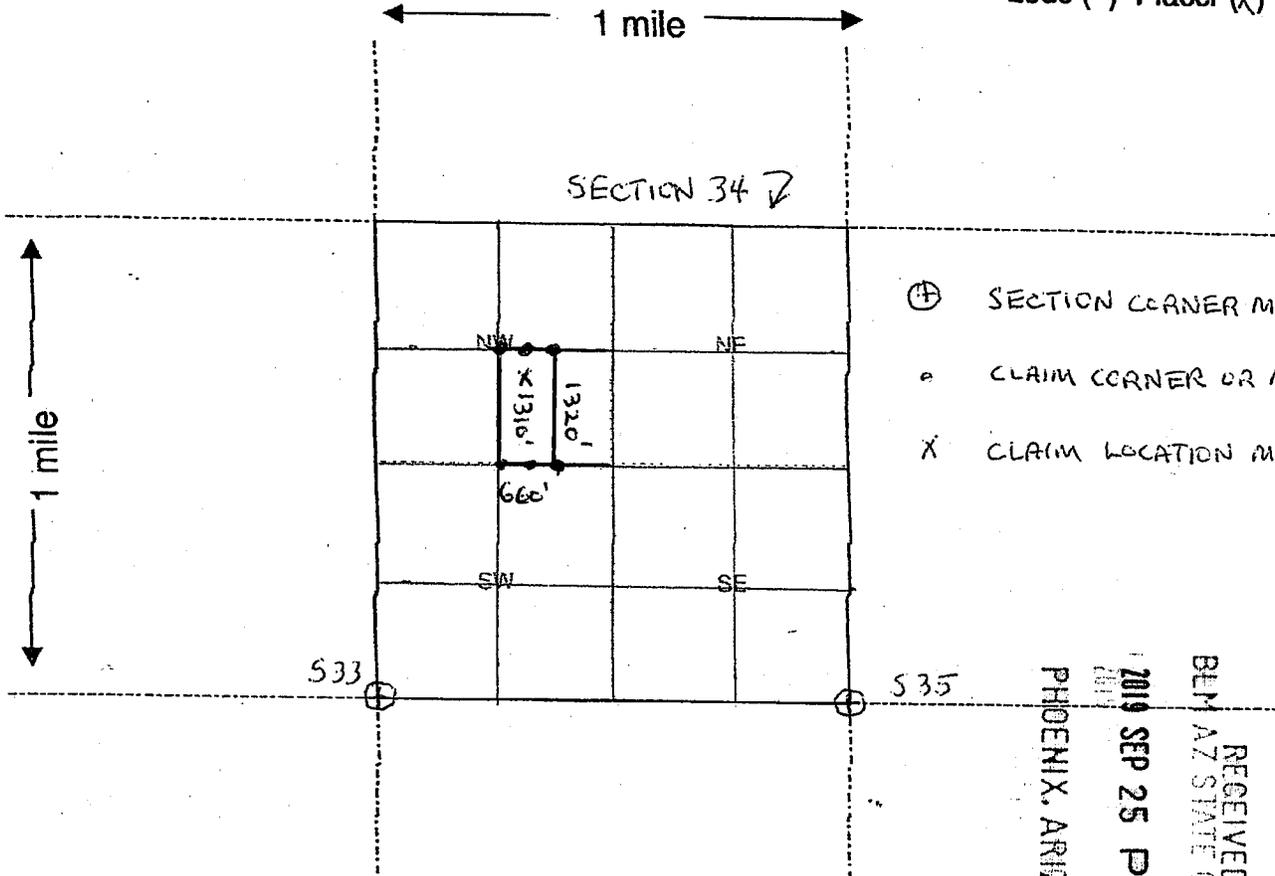
\*\*\*\*\*FINAL ADJUDICATION\*\*\*\*\*

DATE \_\_\_\_\_ INITIALS \_\_\_\_\_



**MINING CLAIM MAP**

Lode ( ) Placer (x)



- ⊕ SECTION CORNER MONUMENT
- o CLAIM CORNER OR MID MARKER
- X CLAIM LOCATION MONUMENT

Scale : 1" = 2000 feet

RECEIVED  
 BLM AZ STATE OFFICE  
 2019 SEP 25 P 2:01  
 PHOENIX, ARIZONA

1. The above map depicts the KILCULLEN DIG #59 mining claim, which is located in Section (s) 34, Township 6 N, Range 6 W, Gila and Salt River Base and Meridian, MARICOPA County, Arizona.

2. The type of corner and location monuments used are as follows: 2" x 2" x 4' WOOD POSTS

3. The bearings and distances in degrees and feet between claim corners are as depicted on the map.

Form MCF100a  
 Revised July 2005

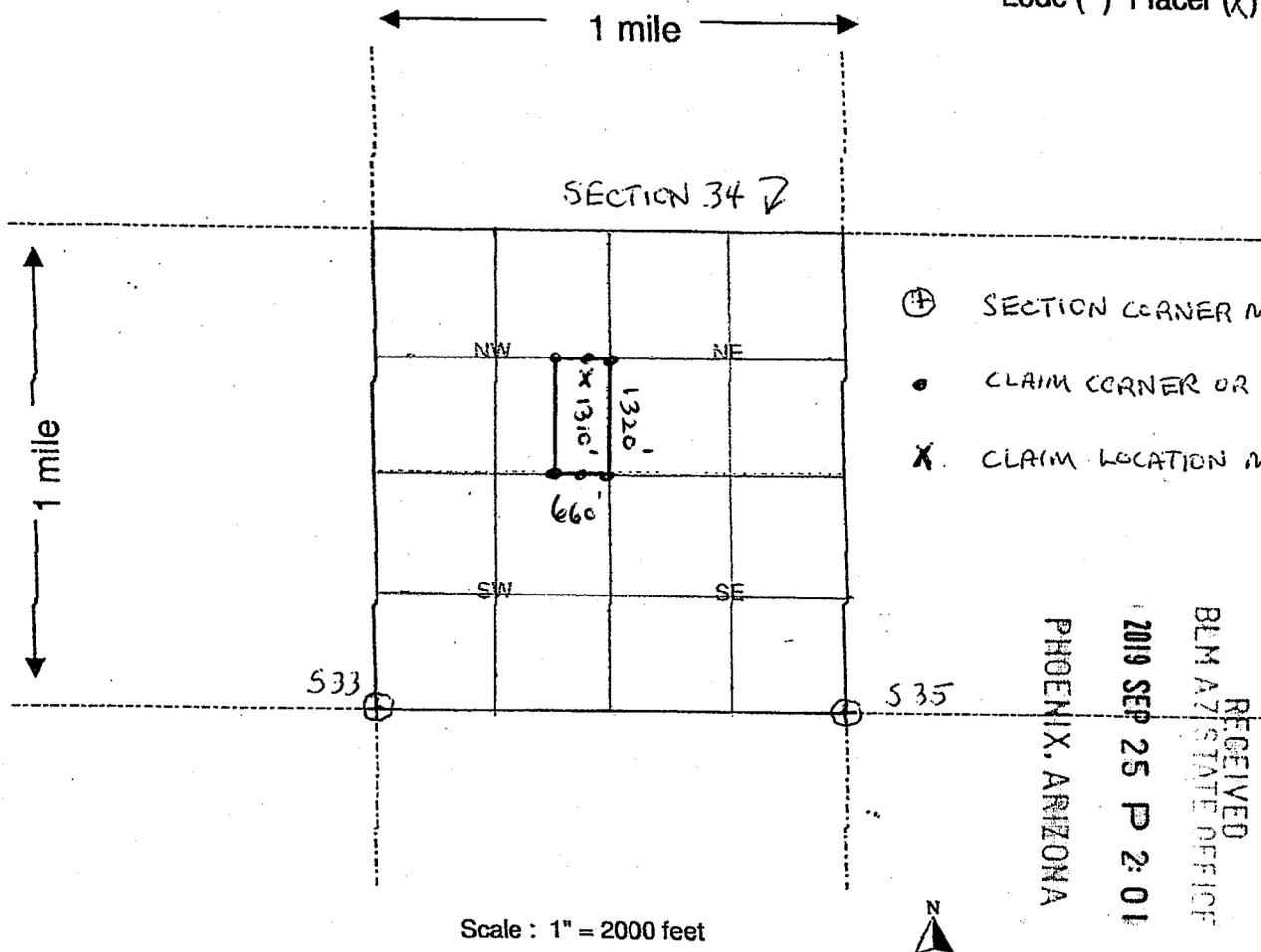
This form is available from the Arizona Department of Mines & Mineral Resources and may be reproduced.

AMC451090



**MINING CLAIM MAP**

Lode ( ) Placer (x)



- ⊕ SECTION CORNER MONUMENT
- CLAIM CORNER OR MID MARKER
- x CLAIM LOCATION MONUMENT

RECEIVED  
 BLM AZ STATE OFFICE  
 2019 SEP 25 P 2:01  
 PHOENIX, ARIZONA

Scale : 1" = 2000 feet

1. The above map depicts the KILCULLEN DIG #58 mining claim, which is located in Section (s) 34, Township 6 N, Range 6 W, Gila and Salt River Base and Meridian, MARICOPA County, Arizona.

2. The type of corner and location monuments used are as follows: 2" x 2" x 4' WOOD POSTS

3. The bearings and distances in degrees and feet between claim corners are as depicted on the map.

Form MCF100a  
 Revised July 2005

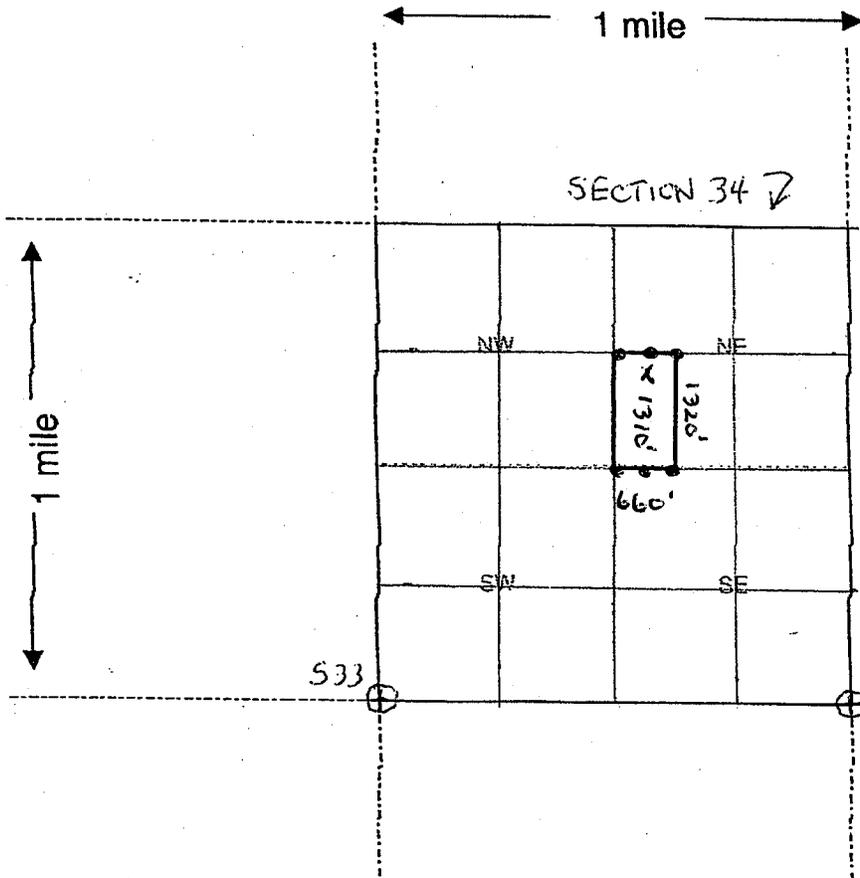
This form is available from the Arizona Department of Mines & Mineral Resources and may be reproduced.

AMC451091



**MINING CLAIM MAP**

Lode ( ) Placer (x)



- ⊕ SECTION CORNER MONUMENT
- CLAIM CORNER OR MID MARKER
- X CLAIM LOCATION MONUMENT

RECEIVED  
 BLM AZ STATE OFFICE  
 2019 SEP 25 P 2:01  
 PHOENIX ARIZONA

Scale : 1" = 2000 feet



1. The above map depicts the KILCULLEN DIG #57 mining claim, which is located in Section (s) 34, Township 6 N, Range 6 W, Gila and Salt River Base and Meridian, MARICOPA County, Arizona.

2. The type of corner and location monuments used are as follows: 2" x 2" x 4' WOOD POSTS

3. The bearings and distances in degrees and feet between claim corners are as depicted on the map.

Form MCF100a  
 Revised July 2005

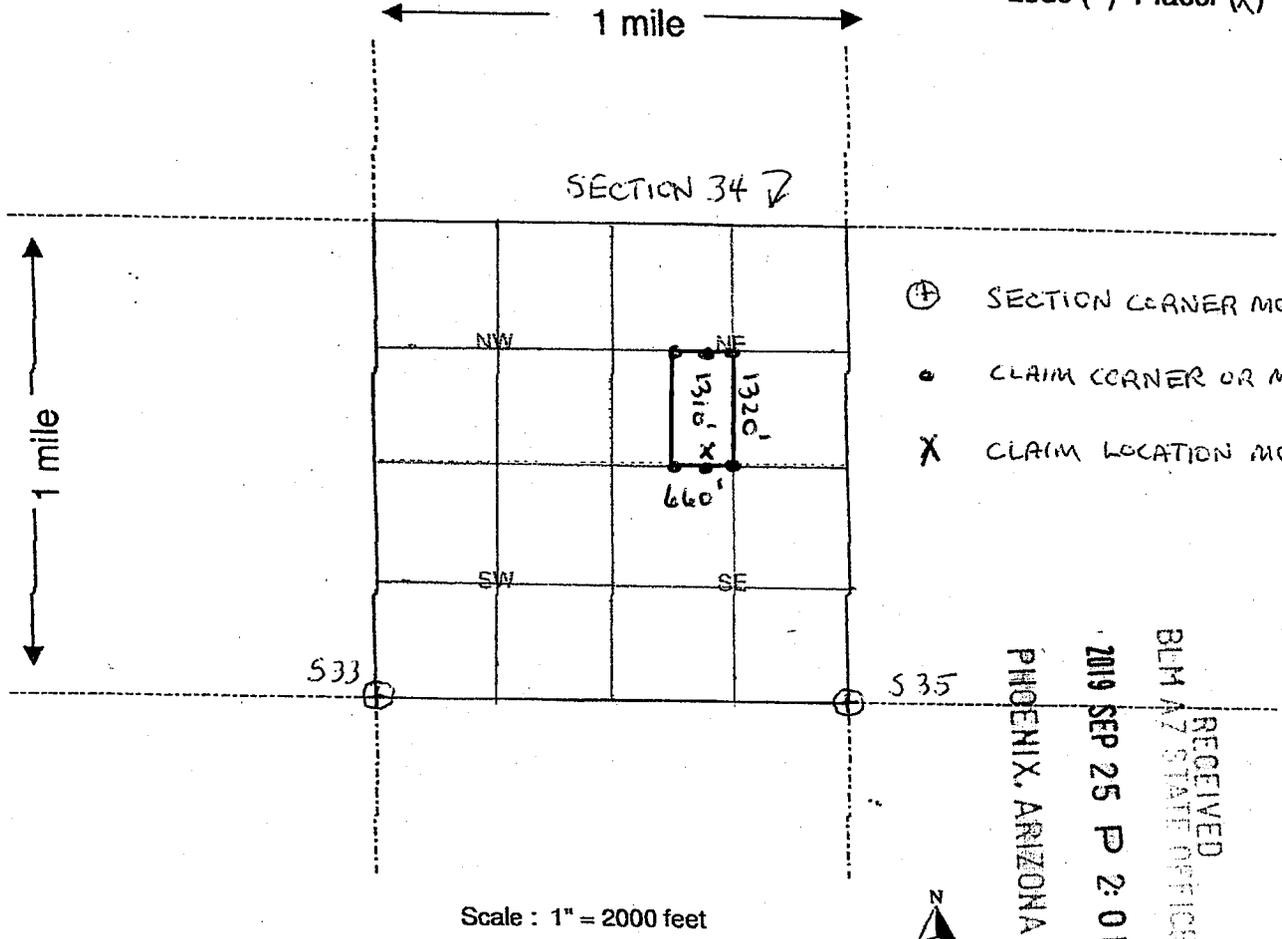
This form is available from the Arizona Department of Mines & Mineral Resources and may be reproduced.

AMC451092



**MINING CLAIM MAP**

Lode ( ) Placer (x)



- ⊕ SECTION CORNER MONUMENT
- CLAIM CORNER OR MID MARKER
- X CLAIM LOCATION MONUMENT

RECEIVED  
 BEH AZ STATE OFFICE  
 2019 SEP 25 P 2:01  
 PHOENIX, ARIZONA

Scale : 1" = 2000 feet

1. The above map depicts the KILCULLEN DIG #56 mining claim, which is located in Section (s) 34, Township 6 N, Range 6 W, Gila and Salt River Base and Meridian, MARICOPA County, Arizona.
2. The type of corner and location monuments used are as follows: 2" x 2" x 4' WOOD POSTS
3. The bearings and distances in degrees and feet between claim corners are as depicted on the map.

Form MCF100a  
 Revised July 2005

This form is available from the Arizona Department of Mines & Mineral Resources and may be reproduced.

ANCH 451093

**LOCATION NOTICE FOR PLACER MINING CLAIM**

NOTICE IS HEREBY GIVEN that the Kilcullen Dig#55

placer mining claim has been located by

Brian Cullen whose current mailing

address is 36116 N 367<sup>TH</sup> Ave

Wickenburg AZ 85390

RECEIVED  
BLM AZ STATE OFFICE  
PHOENIX, ARIZONA  
2019 SEP 25 P 2:01  
BLM  
Date  
Stamp

The general course of this claim is NORTH - SOUTH and it is situated in

MARICOPA County, Arizona.

This claim is 1320 feet in length and 660 feet in width. This claim runs from the

location monument on which this location notice is posted approximately 10 feet in a SOUTH

direction to the SOUTH end line and 1310 feet in a NORTH direction to the NORTH end line.

This claim is marked by four monuments, one at each corner of the claim.

The location monument on which this notice is posted is situated within Section 34, Township

6 N, Range 6 W, Gila Salt River Base and Meridian, Arizona. This claim encompasses

portions of the following legal subdivision(s) if located by legal subdivision or the following quarter section (s),

section (s), Township (s) and Range (s) W 1/2 SW 1/4 NE 1/4 S34 6N - 6W


Gila Salt River Base and Meridian, Arizona.

The locality of this claim with reference to some natural object or permanent monument and additional information (if any) concerning its locality are as follows: FROM LOCATION MONUMENT

NORTH 1630' THEN EAST 990' TO THE S34 NORTHEAST CORNER

SECTION MONUMENT

DATED AND POSTED on the ground this 7<sup>th</sup> day of September, 2019.

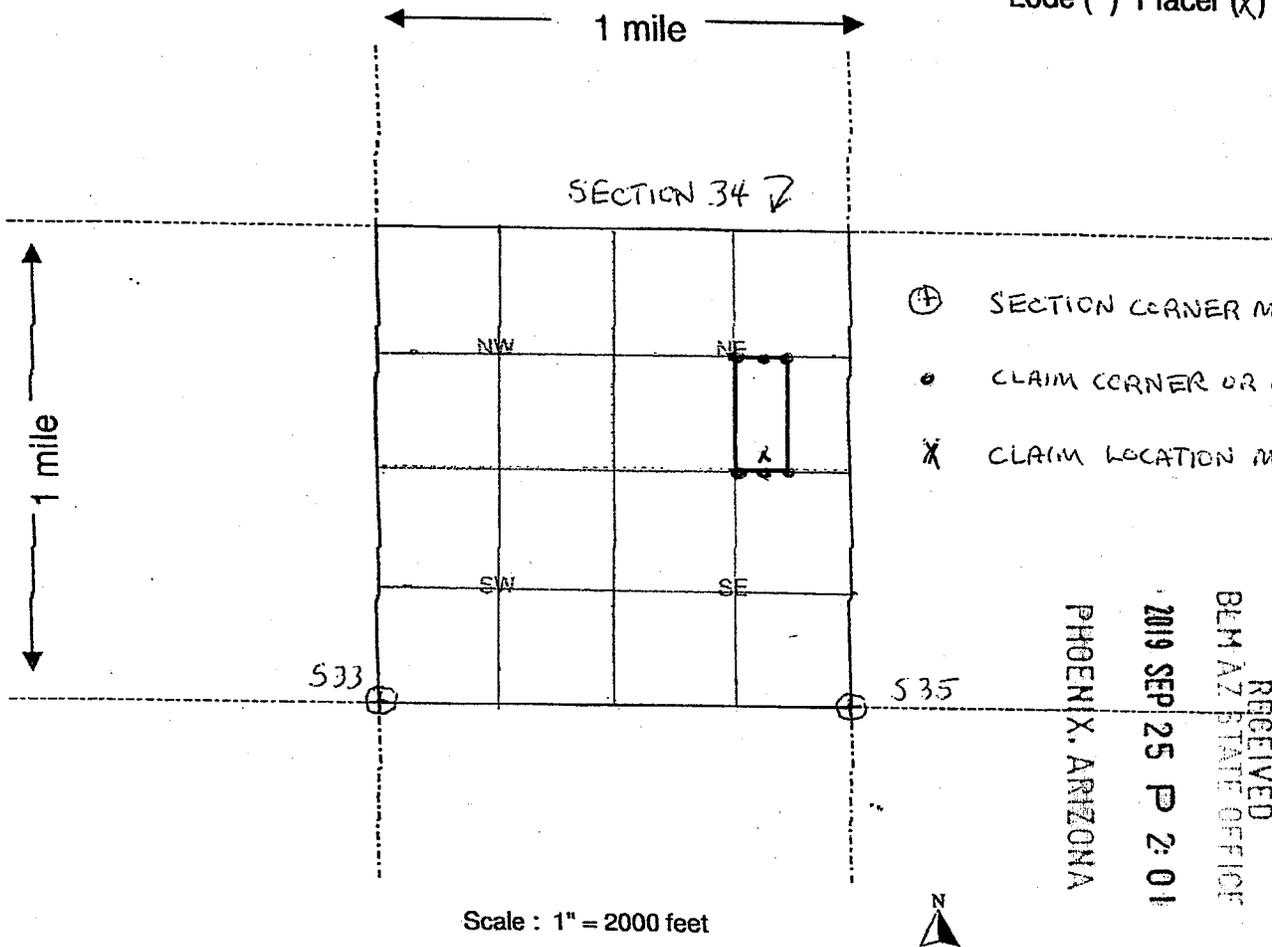
LOCATOR(S) Brian Cullen x 

Form MCF102  
Revised July 2005

ARCH 457094

**MINING CLAIM MAP**

Lode ( ) Placer (x)



- ⊕ SECTION CORNER MONUMENT
- CLAIM CORNER OR MID MARKER
- x CLAIM LOCATION MONUMENT

RECEIVED  
 BLM AZ STATE OFFICE  
 2019 SEP 25 P 2:01  
 PHOENIX, ARIZONA

Scale : 1" = 2000 feet

1. The above map depicts the KILCULLEN DIG #55 mining claim, which is located in Section (s) 34, Township 6 N, Range 6 W, Gila and Salt River Base and Meridian, MARICOPA County, Arizona.

2. The type of corner and location monuments used are as follows: 2" x 2" x 4' WOOD POSTS

3. The bearings and distances in degrees and feet between claim corners are as depicted on the map.

Form MCF100a  
 Revised July 2005

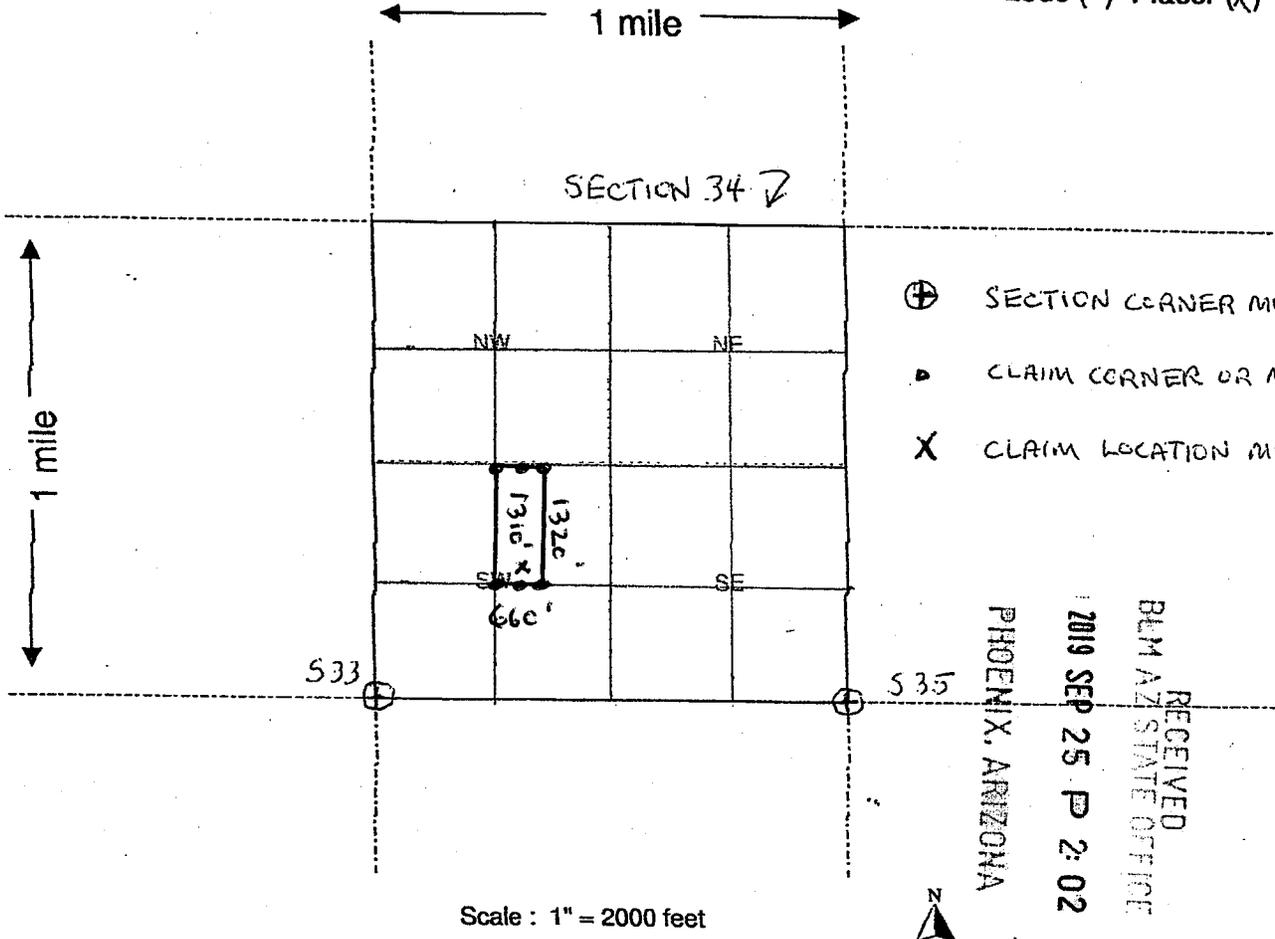
This form is available from the Arizona Department of Mines & Mineral Resources and may be reproduced.

AMC457094



**MINING CLAIM MAP**

Lode ( ) Placer (X)



- ⊕ SECTION CORNER MONUMENT
- ▴ CLAIM CORNER OR MID MARKER
- X CLAIM LOCATION MONUMENT

1. The above map depicts the KILCULLEN DIG # 54 mining claim, which is located in Section (s) 34, Township 6 N, Range 6 W, Gila and Salt River Base and Meridian, MARICOPA County, Arizona.

2. The type of corner and location monuments used are as follows: 2" x 2" x 4' WOOD POSTS

3. The bearings and distances in degrees and feet between claim corners are as depicted on the map.

Form MCF100a  
Revised July 2005

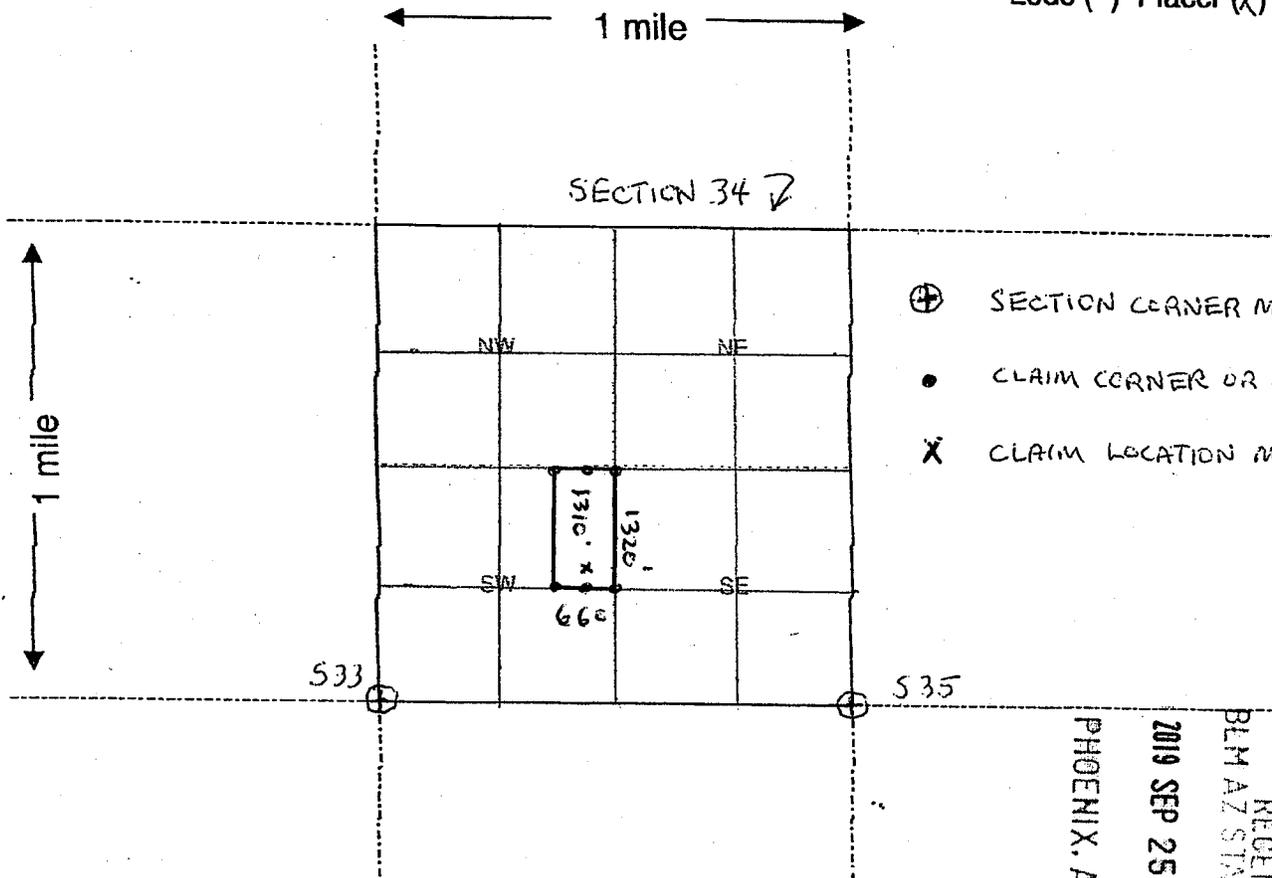
This form is available from the Arizona Department of Mines & Mineral Resources and may be reproduced.

AMC451095



**MINING CLAIM MAP**

Lode ( ) Placer (x)



Scale : 1" = 2000 feet



RECEIVED  
BLM AZ STATE OFFICE  
2019 SEP 25 P 2:02  
PHOENIX, ARIZONA

AMC451096

1. The above map depicts the KILCULLEN DIG # 53 mining claim, which is located in Section(s) 34, Township 6 N, Range 6 W, Gila and Salt River Base and Meridian, MARICOPA County, Arizona.

2. The type of corner and location monuments used are as follows: 2" x 2" x 4' WOOD POSTS

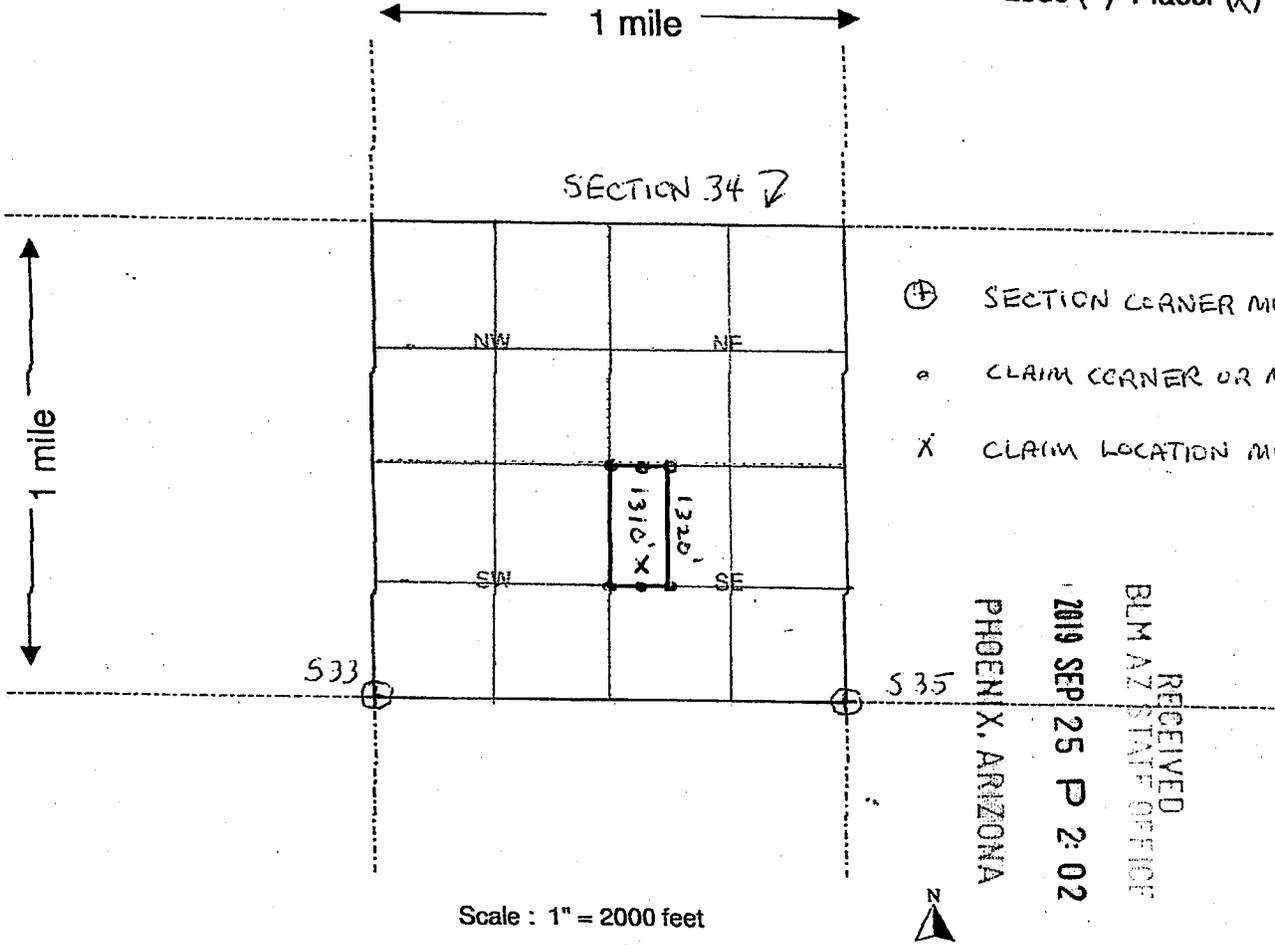
3. The bearings and distances in degrees and feet between claim corners are as depicted on the map.

Form MCF100a  
Revised July 2005



**MINING CLAIM MAP**

Lode ( ) Placer (X)



Scale : 1" = 2000 feet

1. The above map depicts the KILCULLEN DIG#52 mining claim, which is located in Section (s) 34, Township 6 N, Range 6 W, Gila and Salt River Base and Meridian, MARICOPA County, Arizona.

2. The type of corner and location monuments used are as follows: 2" x 2" x 4' WOOD POSTS

3. The bearings and distances in degrees and feet between claim corners are as depicted on the map.

Form MCF100a  
Revised July 2005

This form is available from the Arizona Department of Mines & Mineral Resources and may be reproduced.

AMC457097

**LOCATION NOTICE FOR PLACER MINING CLAIM**

NOTICE IS HEREBY GIVEN that the Kilcullen Dig#51

placer mining claim has been located by

Brian Cullen whose current mailing

address is 36116 N 367<sup>TH</sup> Ave

Wickenburg AZ 85390

RECEIVED  
BLM  
Date  
Stamp  
2019 SEP 25 P 2:02  
PHOENIX, ARIZONA  
BLM AZ STATE OFFICE

The general course of this claim is NORTH - SOUTH and it is situated in

MARICOPA County, Arizona.

This claim is 1320 feet in length and 660 feet in width. This claim runs from the

location monument on which this location notice is posted approximately 10 feet in a SOUTH

direction to the SOUTH end line and 1310 feet in a NORTH direction to the NORTH end line.

This claim is marked by four monuments, one at each corner of the claim.

The location monument on which this notice is posted is situated within Section 34, Township

6 N, Range 6 W, Gila Salt River Base and Meridian, Arizona. This claim encompasses

portions of the following legal subdivision(s) if located by legal subdivision or the following quarter section (s),

section (s), Township (s) and Range (s) E 1/2 NW 1/4 SE 1/4 S34 6N-6W

Gila Salt River Base and Meridian, Arizona.


The locality of this claim with reference to some natural object or permanent monument and additional

information (if any) concerning its locality are as follows: FROM LOCATION MONUMENT

SOUTH 1330' THEN EAST 1650' TO S34 SOUTHEAST CORNER

SECTION MONUMENT

DATED AND POSTED on the ground this 7<sup>th</sup> day of September, 2019.

LOCATOR(S) Brian Cullen x 

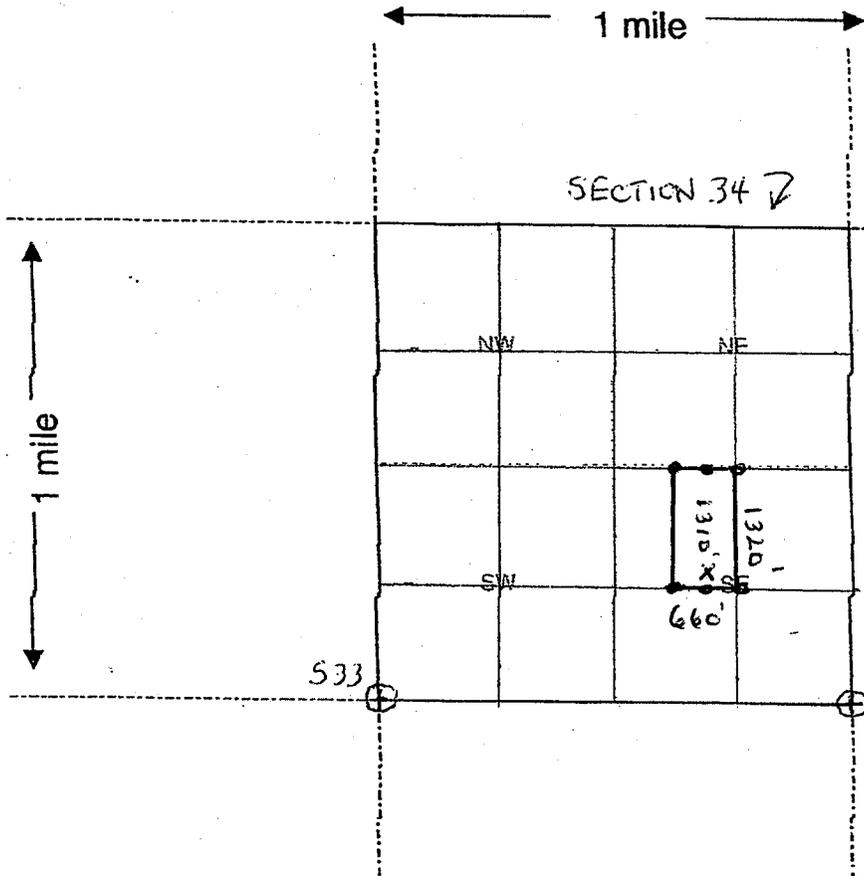
Form MCF102  
Revised July 2005

This form is available from the Arizona Department of Mines & Mineral Resources and may be reproduced.

AMC457098

**MINING CLAIM MAP**

Lode ( ) Placer (x)



- ⊕ SECTION CORNER MONUMENT
- CLAIM CORNER OR MID MARKER
- X CLAIM LOCATION MONUMENT

PHOENIX, ARIZONA

2019 SEP 25 P 2:02

RECEIVED  
BLM AZ STATE OFFICE

Scale : 1" = 2000 feet



1. The above map depicts the KILCULLEN DIG #51 mining claim, which is located in Section (s) 34, Township 6 N, Range 6 W, Gila and Salt River Base and Meridian, MARICOPA County, Arizona.

2. The type of corner and location monuments used are as follows: 2" x 2" x 4' WOOD POSTS

3. The bearings and distances in degrees and feet between claim corners are as depicted on the map.

Form MCF100a  
Revised July 2005

This form is available from the Arizona Department of Mines & Mineral Resources and may be reproduced.

AMC451098

**LOCATION NOTICE FOR PLACER MINING CLAIM**

NOTICE IS HEREBY GIVEN that the Kilcullen Dig# 50  
\_\_\_\_\_ placer mining claim has been located by  
Brian Cullen whose current mailing  
address is 36116 N 367<sup>TH</sup> Ave  
Wickenburg AZ 85390

RECEIVED  
BLM AZ STATE OFFICE  
PHOENIX, ARIZONA  
2019 SEP 25 P 2:02  
BLM  
Date  
Stamp


The general course of this claim is NORTH - SOUTH and it is situated in  
MARICOPA County, Arizona.

This claim is 1320 feet in length and 660 feet in width. This claim runs from the  
location monument on which this location notice is posted approximately 10 feet in a NORTH  
direction to the NORTH end line and 1310 feet in a SOUTH direction to the SOUTH end line.  
This claim is marked by four monuments, one at each corner of the claim.

The location monument on which this notice is posted is situated within Section 34, Township  
6 N, Range 6 W, Gila Salt River Base and Meridian, Arizona. This claim encompasses  
portions of the following legal subdivision(s) if located by legal subdivision or the following quarter section (s),  
section (s), Township (s) and Range (s) W 1/2 NE 1/4 SE 1/4 S34 6N-6W  
\_\_\_\_\_, Gila Salt River Base and Meridian, Arizona.

The locality of this claim with reference to some natural object or permanent monument and additional  
information (if any) concerning its locality are as follows: FROM LOCATION MONUMENT  
SOUTH 2630' THEN EAST 990' TO S34 SOUTHEAST CORNER  
SECTION MONUMENT

DATED AND POSTED on the ground this 7<sup>th</sup> day of September, 2019.

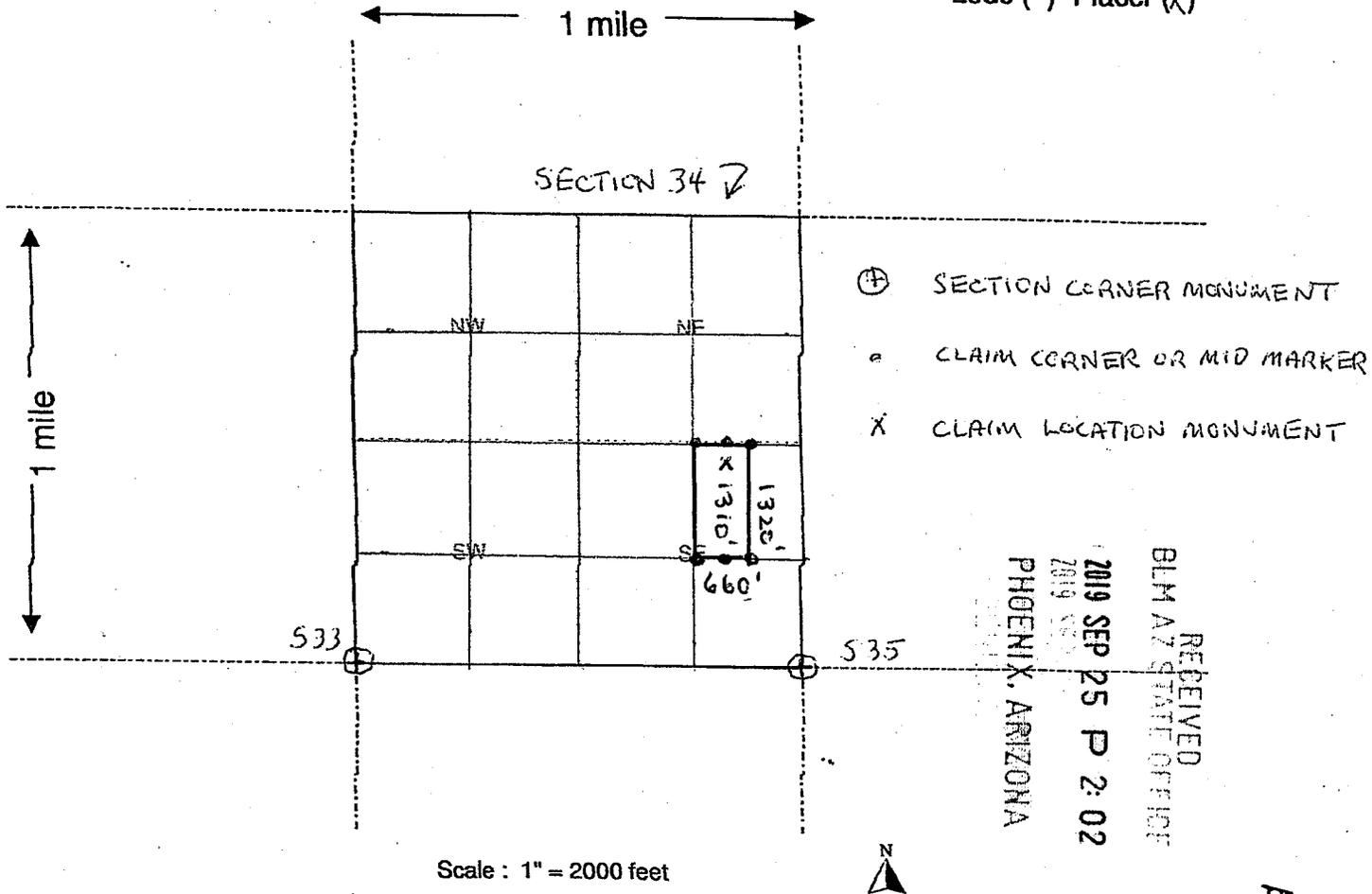
LOCATOR(s) Brian Cullen x 

Form MCF102  
Revised July 2005

AMC 457099

**MINING CLAIM MAP**

Lode ( ) Placer (x)



ANCL457099

- The above map depicts the KILCULLEN DIG #50 mining claim, which is located in Section (s) 34, Township 6 N, Range 6 W, Gila and Salt River Base and Meridian, MARICOPA County, Arizona.
- The type of corner and location monuments used are as follows: 2" x 2" x 4' WOOD POSTS
- The bearings and distances in degrees and feet between claim corners are as depicted on the map.

Form MCF100a  
Revised July 2005

**LOCATION NOTICE FOR PLACER MINING CLAIM**

NOTICE IS HEREBY GIVEN that the Kilcullen Dig# 49

placer mining claim has been located by

Brian Cullen whose current mailing

address is 36116 N 367<sup>TH</sup> Ave

Wickenburg AZ 85390

RECEIVED  
BLM AZ STATE OFFICE  
2019 SEP 25 P 2:02  
PHOENIX, ARIZONA  
BLM  
Date  
Stamp

The general course of this claim is NORTH-SOUTH and it is situated in

MARICOPA County, Arizona.

This claim is 1320 feet in length and 660 feet in width. This claim runs from the

location monument on which this location notice is posted approximately 10 feet in a NORTH

direction to the NORTH end line and 1310 feet in a SOUTH direction to the SOUTH end line.

This claim is marked by four monuments, one at each corner of the claim.

The location monument on which this notice is posted is situated within Section 34, Township

6 N, Range 6 W, Gila Salt River Base and Meridian, Arizona. This claim encompasses

portions of the following legal subdivision(s) if located by legal subdivision or the following quarter section (s),

section (s), Township (s) and Range (s) E 1/2 NE 1/4 SE 1/4 S 34 6N-6W

Gila Salt River Base and Meridian, Arizona.

The locality of this claim with reference to some natural object or permanent monument and additional information (if any) concerning its locality are as follows: FROM LOCATION MONUMENT SOUTH

2630' THEN EAST 330' TO S 34 SOUTHEAST CORNER SECTION

MONUMENT

DATED AND POSTED on the ground this 7<sup>th</sup> day of September, 2019.

LOCATOR(s) Brian Cullen x 

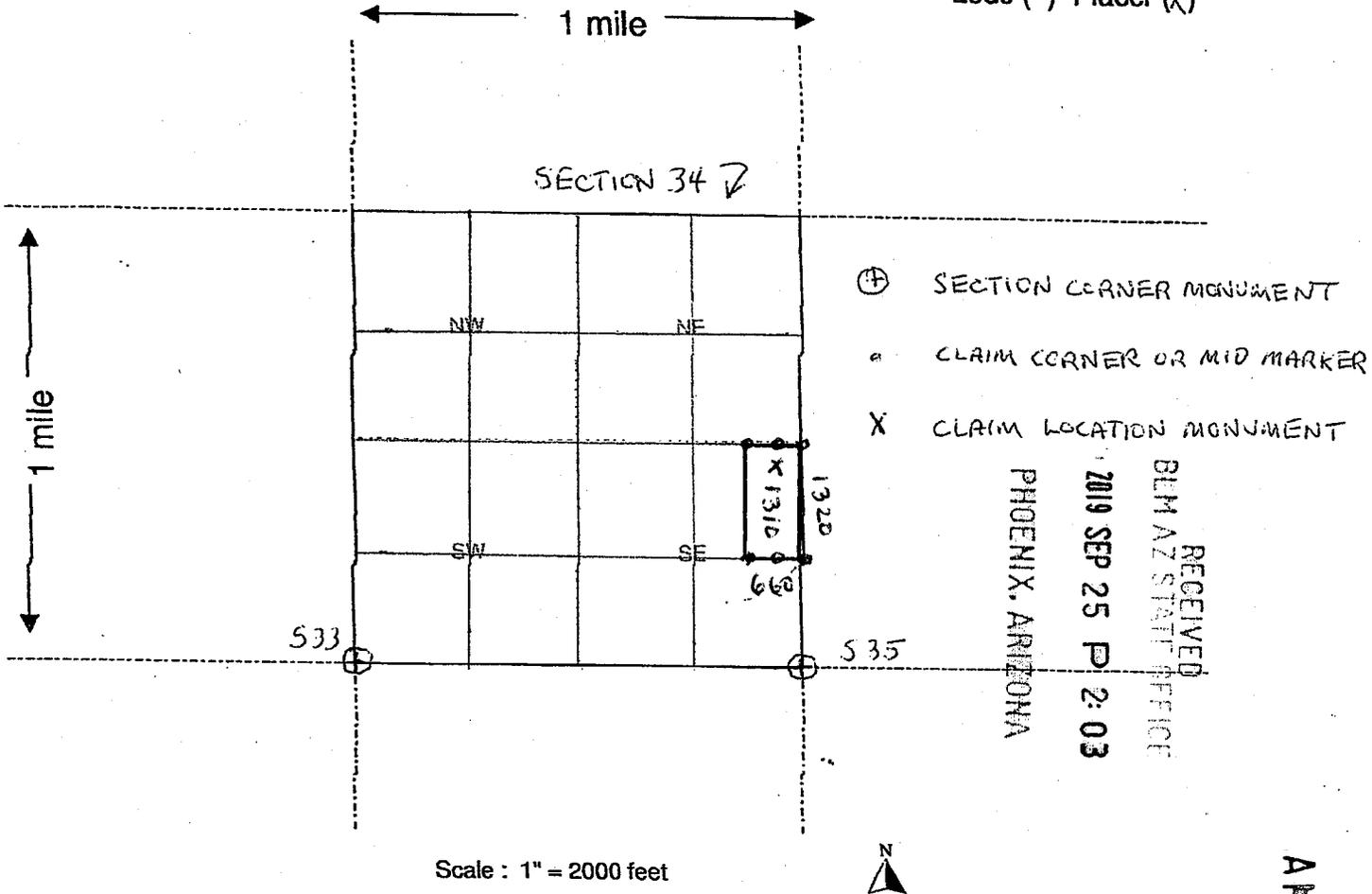
Form MCF102  
Revised July 2005

This form is available from the Arizona Department of Mines & Mineral Resources and may be reproduced.

ANC457100

**MINING CLAIM MAP**

Lode ( ) Placer (X)



- ⊕ SECTION CORNER MONUMENT
- CLAIM CORNER OR MID MARKER
- X CLAIM LOCATION MONUMENT

RECEIVED  
 BLM AZ STATE OFFICE  
 2019 SEP 25 P 2:03  
 PHOENIX, ARIZONA

Scale : 1" = 2000 feet

1. The above map depicts the KILCULLEN DIG #49 mining claim, which is located in Section (s) 34, Township 6 N, Range 6 W, Gila and Salt River Base and Meridian, MARICOPA County, Arizona.

2. The type of corner and location monuments used are as follows: 2" x 2" x 4' WOOD POSTS

3. The bearings and distances in degrees and feet between claim corners are as depicted on the map.

Form MCF100a  
 Revised July 2005

This form is available from the Arizona Department of Mines & Mineral Resources and may be reproduced.

AMC457100

**LOCATION NOTICE FOR PLACER MINING CLAIM**

NOTICE IS HEREBY GIVEN that the Kilcullen Dig# 48  
\_\_\_\_\_ placer mining claim has been located by  
Brian Cullen whose current mailing  
address is 36116 N 367<sup>TH</sup> Ave  
Wickenburg AZ 85390

RECEIVED  
BLM AZ STATE OFFICE  
2019 SEP 25 P 2:03  
PHOENIX, ARIZONA  
BLM  
Date  
Stamp

The general course of this claim is NORTH-SOUTH and it is situated in  
MARICOPA County, Arizona.

This claim is 1320 feet in length and 660 feet in width. This claim runs from the  
location monument on which this location notice is posted approximately 10 feet in a NORTH  
direction to the NORTH end line and 1310 feet in a SOUTH direction to the SOUTH end line.  
This claim is marked by four monuments, one at each corner of the claim.

The location monument on which this notice is posted is situated within Section 34, Township  
6 N, Range 6 W, Gila Salt River Base and Meridian, Arizona. This claim encompasses  
portions of the following legal subdivision(s) if located by legal subdivision or the following quarter section (s),  
section (s), Township (s) and Range (s) W 1/2 SE 1/4 SW 1/4 S34 6N-6W  
\_\_\_\_\_, Gila Salt River Base and Meridian, Arizona.

The locality of this claim with reference to some natural object or permanent monument and additional  
information (if any) concerning its locality are as follows: FROM LOCATION MONUMENT  
SOUTH 1310' THE WEST 1650 TO S34 SOUTHWEST CORNER  
MONUMENT

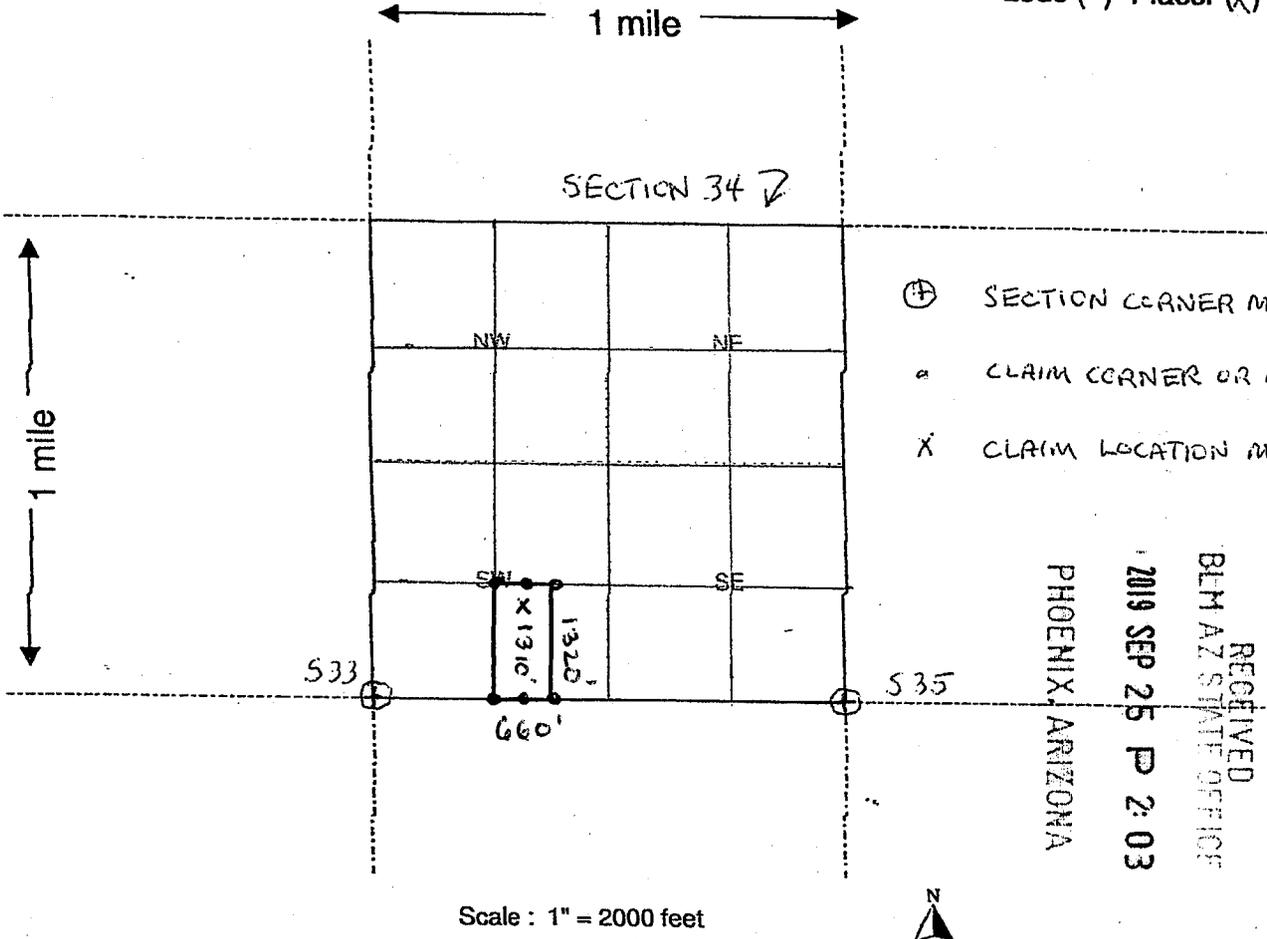
DATED AND POSTED on the ground this 7<sup>th</sup> day of September, 2019.  
LOCATOR (s) Brian Cullen x 

Form MCF102  
Revised July 2005

AMC457101

**MINING CLAIM MAP**

Lode ( ) Placer (X)



- ⊕ SECTION CORNER MONUMENT
- a CLAIM CORNER OR MID MARKER
- X CLAIM LOCATION MONUMENT

RECEIVED  
 BLM AZ STATE OFFICE  
 2019 SEP 25 P 2:03  
 PHOENIX, ARIZONA

Scale : 1" = 2000 feet

1. The above map depicts the KILCULLEN DIG #48 mining claim, which is located in Section (s) 34, Township 6 N, Range 6 W, Gila and Salt River Base and Meridian, MARICOPA County, Arizona.
2. The type of corner and location monuments used are as follows: 2" x 2" x 4' WOOD POSTS
3. The bearings and distances in degrees and feet between claim corners are as depicted on the map.

Form MCF100a  
 Revised July 2005

This form is available from the Arizona Department of Mines & Mineral Resources and may be reproduced.

AN C457101

**LOCATION NOTICE FOR PLACER MINING CLAIM**

NOTICE IS HEREBY GIVEN that the Kilcullen Dig# 47  
placer mining claim has been located by  
Brian Cullen whose current mailing  
address is 36116 N 367<sup>TH</sup> Ave  
Wickenburg AZ 85390


RECEIVED  
BLM AZ STATE OFFICE  
2019 SEP 25 P 2:03  
PHOENIX, ARIZONA  
BLM  
Date  
Stamp

The general course of this claim is NORTH-SOUTH and it is situated in  
MARICOPA County, Arizona.

This claim is 1320 feet in length and 660 feet in width. This claim runs from the  
location monument on which this location notice is posted approximately 10 feet in a NORTH  
direction to the NORTH end line and 1310 feet in a SOUTH direction to the SOUTH end line.  
This claim is marked by four monuments, one at each corner of the claim.

The location monument on which this notice is posted is situated within Section 34, Township  
6 N, Range 6 W, Gila Salt River Base and Meridian, Arizona. This claim encompasses  
portions of the following legal subdivision(s) if located by legal subdivision or the following quarter section (s),  
section (s), Township (s) and Range (s) E 1/2 SE 1/4 SW 1/4 S34 6N-6W  
Gila Salt River Base and Meridian, Arizona.

The locality of this claim with reference to some natural object or permanent monument and additional  
information (if any) concerning its locality are as follows: FROM THE LOCATION MONUMENT  
SOUTH 1310' THEN WEST 2310' TO S34 SOUTHWEST  
CORNER SECTION MONUMENT

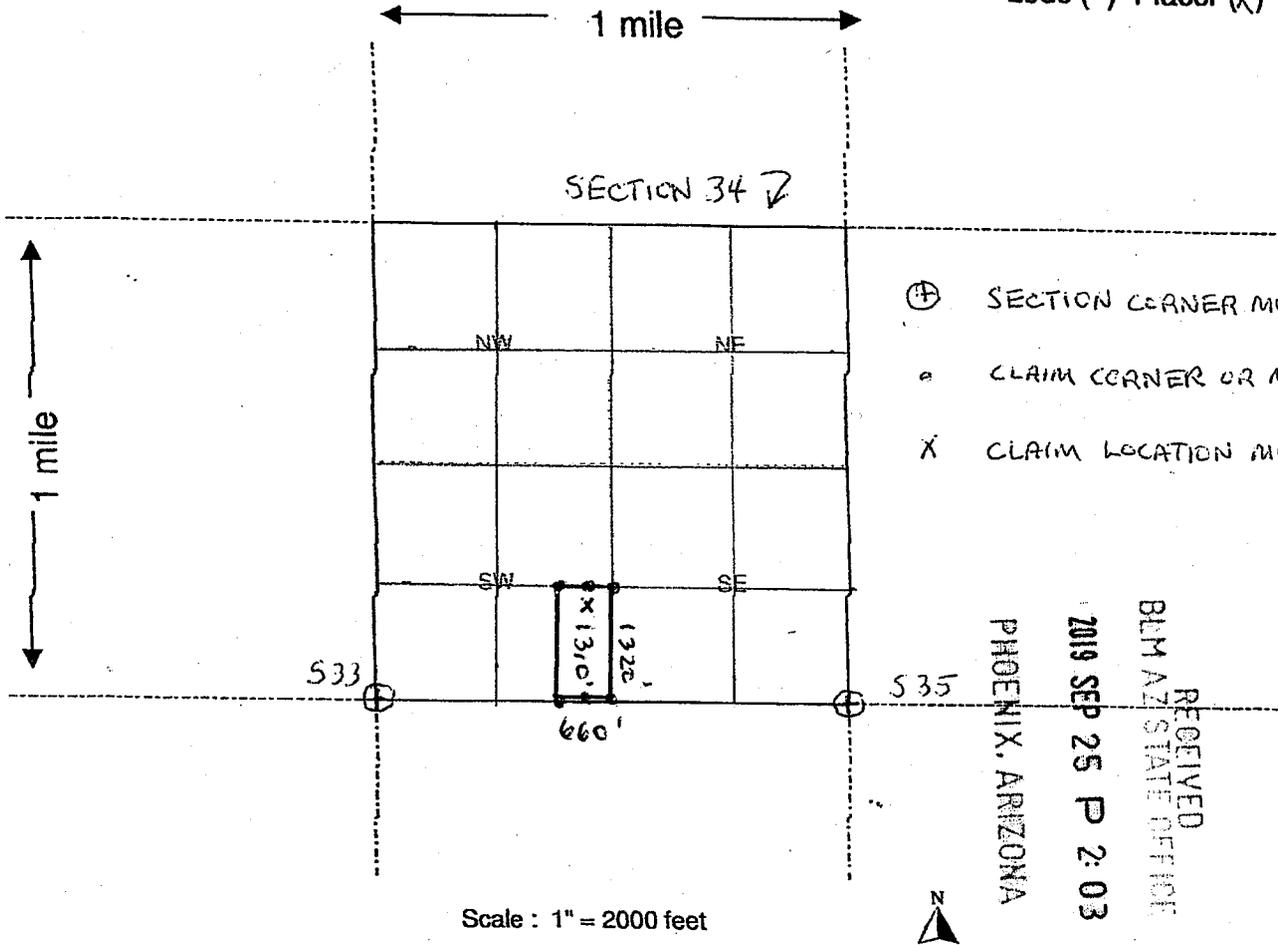
DATED AND POSTED on the ground this 7<sup>th</sup> day of September, 2019.  
LOCATOR (s) Brian Cullen x 

Form MCF102  
Revised July 2005

AMC457102

**MINING CLAIM MAP**

Lode ( ) Placer (X)



1. The above map depicts the KILCULLENDIG # 47 mining claim, which is located in Section (s) 34, Township 6 N, Range 6 W, Gila and Salt River Base and Meridian, MARICOPA County, Arizona.

2. The type of corner and location monuments used are as follows: 2" x 2" x 4' WOOD POSTS

3. The bearings and distances in degrees and feet between claim corners are as depicted on the map.

Form MCF100a  
Revised July 2005

This form is available from the Arizona Department of Mines & Mineral Resources and may be reproduced.

AMC451102

**LOCATION NOTICE FOR PLACER MINING CLAIM**

NOTICE IS HEREBY GIVEN that the Kilcullen Dig#46

\_\_\_\_\_ placer mining claim has been located by

Brian Cullen whose current mailing

address is 36116 N 367<sup>TH</sup> Ave

Wickenburg AZ 85390

RECEIVED  
BLM AZ STATE OFFICE  
2019 SEP 25 P 2:03  
PHOENIX, ARIZONA

BLM  
Date  
Stamp

The general course of this claim is NORTH - SOUTH and it is situated in

MARICOPA County, Arizona.

This claim is 1320 feet in length and 660 feet in width. This claim runs from the

location monument on which this location notice is posted approximately 10 feet in a NORTH

direction to the NORTH end line and 1310 feet in a SOUTH direction to the SOUTH end line.

This claim is marked by four monuments, one at each corner of the claim.

The location monument on which this notice is posted is situated within Section 34, Township

6 N, Range 6 W, Gila Salt River Base and Meridian, Arizona. This claim encompasses

portions of the following legal subdivision(s) if located by legal subdivision or the following quarter section (s),

section (s), Township (s) and Range (s) W 1/2 SW 1/4 SE 1/4 S34 6N-6W

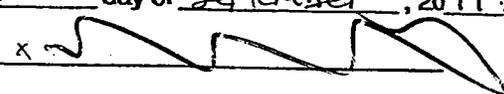
\_\_\_\_\_, Gila Salt River Base and Meridian, Arizona.

The locality of this claim with reference to some natural object or permanent monument and additional information (if any) concerning its locality are as follows: FROM LOCATION MONUMENT

SOUTH 1310' THEN EAST 2310' TO S34 SOUTHEAST CORNER SECTION

MONUMENT

DATED AND POSTED on the ground this 7<sup>th</sup> day of September, 2019.

LOCATOR (s) Brian Cullen x 

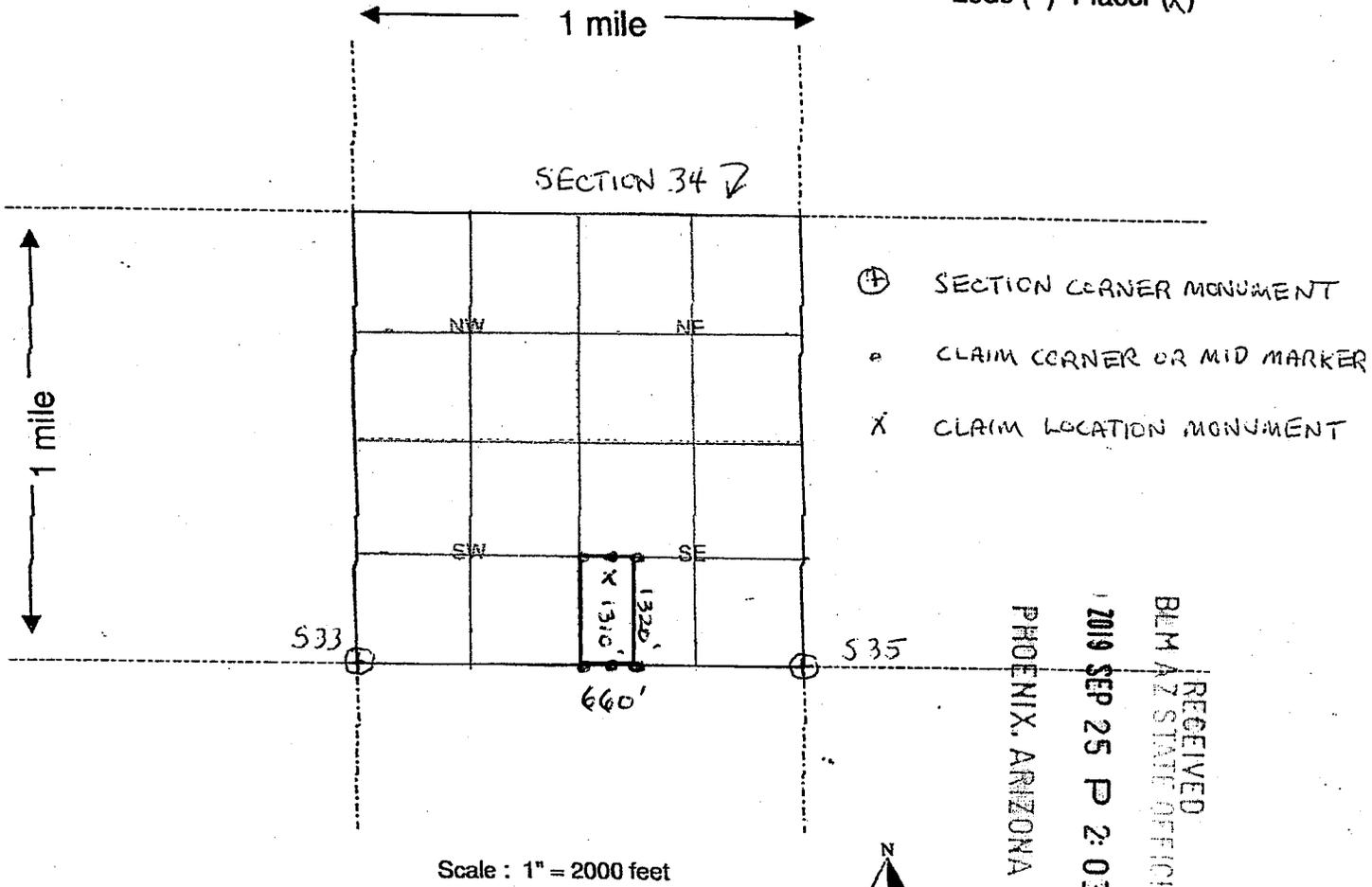
Form MCF102  
Revised July 2005

This form is available from the Arizona Department of Mines & Mineral Resources and may be reproduced.

ARC457103

**MINING CLAIM MAP**

Lode ( ) Placer (x)



- The above map depicts the KILCULLEN DIG # 46 mining claim, which is located in Section (s) 34, Township 6 N, Range 6 W, Gila and Salt River Base and Meridian, MARICOPA County, Arizona.
- The type of corner and location monuments used are as follows: 2" x 2" x 4' WOOD POSTS
- The bearings and distances in degrees and feet between claim corners are as depicted on the map.

Form MCF100a  
Revised July 2005

This form is available from the Arizona Department of Mines & Mineral Resources and may be reproduced.

AMC457103

**LOCATION NOTICE FOR PLACER MINING CLAIM**

NOTICE IS HEREBY GIVEN that the Kilcullen Dig# 45  
placer mining claim has been located by  
Brian Cullen whose current mailing  
address is 36116 N 367<sup>TH</sup> Ave  
Wickenburg AZ 85390

RECEIVED  
BLM AZ STATE OFFICE  
2019 SEP 25 P 2:03  
PHOENIX, ARIZONA  
BLM  
Date  
Stamp

The general course of this claim is: NORTH-SOUTH and it is situated in  
MARICOPA County, Arizona.


This claim is 1320 feet in length and 660 feet in width. This claim runs from the  
location monument on which this location notice is posted approximately 10 feet in a NORTH  
direction to the NORTH end line and 1310 feet in a SOUTH direction to the SOUTH end line.

This claim is marked by four monuments, one at each corner of the claim.

The location monument on which this notice is posted is situated within Section 34, Township  
6 N, Range 6 W, Gila Salt River Base and Meridian, Arizona. This claim encompasses  
portions of the following legal subdivision(s) if located by legal subdivision or the following quarter section (s),  
section (s), Township (s) and Range (s) E 1/2 SW 1/4 SE 1/4 S34 6N-6W  
Gila Salt River Base and Meridian, Arizona.

The locality of this claim with reference to some natural object or permanent monument and additional  
information (if any) concerning its locality are as follows: FROM LOCATION MONUMENT  
SOUTH 1310' THEN EAST 1650' TO S34 SOUTHEAST CORNER SECTION  
MONUMENT

DATED AND POSTED on the ground this 7<sup>th</sup> day of September, 2019.

LOCATOR (s) Brian Cullen x 

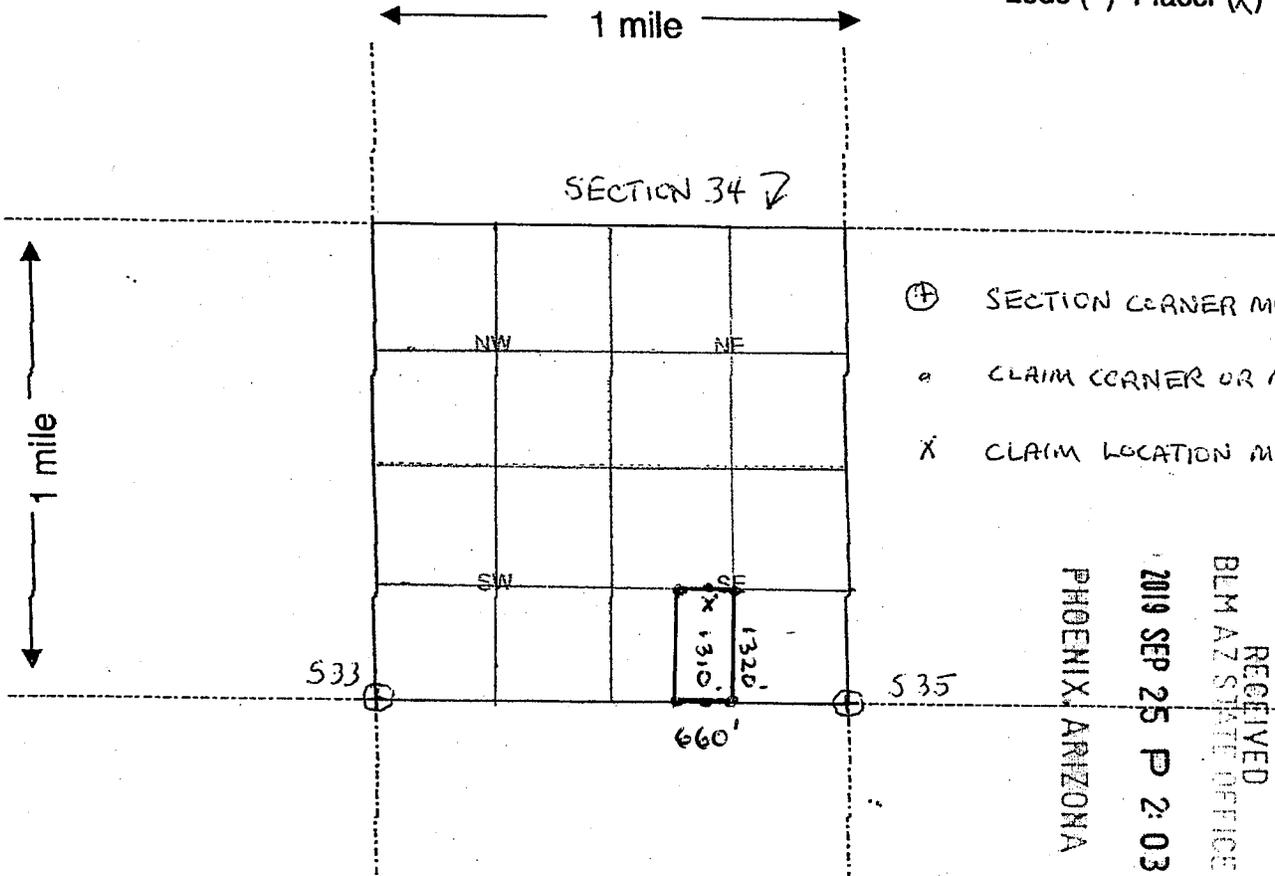
Form MCF102  
Revised July 2005

This form is available from the Arizona Department of Mines & Mineral Resources and may be reproduced.

AMC451104

**MINING CLAIM MAP**

Lode ( ) Placer (x)



- ⊕ SECTION CORNER MONUMENT
- o CLAIM CORNER OR MID MARKER
- X CLAIM LOCATION MONUMENT

RECEIVED  
 BLM AZ STATE OFFICE  
 2019 SEP 25 P 2:03  
 PHOENIX, ARIZONA

Scale : 1" = 2000 feet



1. The above map depicts the KILCULLEN DIG # 45 mining claim, which is located in Section (s) 34, Township 6 N, Range 6 W, Gila and Salt River Base and Meridian, MARICOPA County, Arizona.

2. The type of corner and location monuments used are as follows: 2" x 2" x 4' WOOD POSTS

3. The bearings and distances in degrees and feet between claim corners are as depicted on the map.

Form MCF100a  
 Revised July 2005

This form is available from the Arizona Department of Mines & Mineral Resources and may be reproduced.

AMC457104

**LOCATION NOTICE FOR PLACER MINING CLAIM**

NOTICE IS HEREBY GIVEN that the Kilcullen Dig # 44  
\_\_\_\_\_ placer mining claim has been located by  
Brian Cullen whose current mailing  
address is 36116 N 367<sup>th</sup> Ave  
Wickenburg AZ 85390

RECEIVED  
BLM  
Date  
Stamp  
2019 SEP 25 P 2:03  
PHOENIX, ARIZONA

The general course of this claim is EAST-WEST and it is situated in  
MARICOPA County, Arizona.

This claim is 1320 feet in length and 660 feet in width. This claim runs from the  
location monument on which this location notice is posted approximately 10 feet in a WEST  
direction to the WEST end line and 1310 feet in a EAST direction to the EAST end line.  
This claim is marked by four monuments, one at each corner of the claim.

The location monument on which this notice is posted is situated within Section 36, Township  
6 N, Range 6 W, Gila Salt River Base and Meridian, Arizona. This claim encompasses  
portions of the following legal subdivision(s) if located by legal subdivision or the following quarter section (s),  
section (s), Township (s) and Range (s) N 1/2 SW 1/4 SW 1/4 S36 6N 6W  
\_\_\_\_\_, Gila Salt River Base and Meridian, Arizona.

The locality of this claim with reference to some natural object or permanent monument and additional  
information (if any) concerning its locality are as follows: 10' W & 9905 to S35 SE  
CORNER SECTION MONUMENT

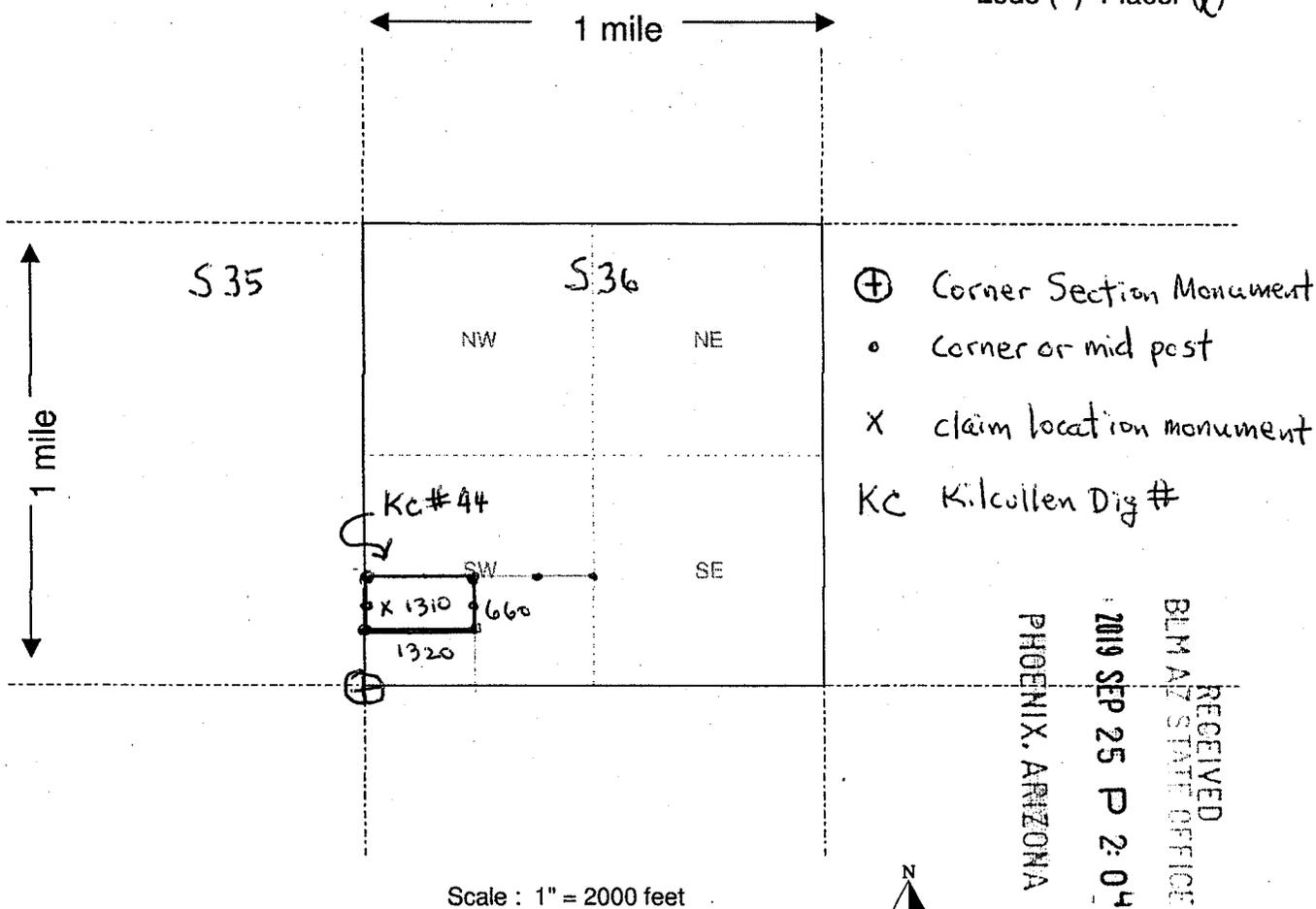
DATED AND POSTED on the ground this 7<sup>th</sup> day of September, 2019.  
LOCATOR (s) Brian Cullen

Form MCF102  
Revised July 2005

AMC457105

**MINING CLAIM MAP**

Lode ( ) Placer (x)



Scale : 1" = 2000 feet

1. The above map depicts the Kilcullen Dig # 44 mining claim, which is located in Section (s) 36, Township 6 N, Range 6 W, Gila and Salt River Base and Meridian, Maricopa County, Arizona.
2. The type of corner and location monuments used are as follows: 2" x 2" x 4' WOOD POST
3. The bearings and distances in degrees and feet between claim corners are as depicted on the map.

Form MCF100a  
Revised July 2005

This form is available from the Arizona Department of Mines & Mineral Resources and may be reproduced.

AN451105

**LOCATION NOTICE FOR PLACER MINING CLAIM**

NOTICE IS HEREBY GIVEN that the Kilcullen Dig # 43

\_\_\_\_\_ placer mining claim has been located by

Brian Cullen whose current mailing

address is 36116 N 367<sup>th</sup> Ave

Wickenburg AZ 85390

RECEIVED  
BLM AZ STATE OFFICE  
2019 SEP 25 P 2:04  
PHOENIX, ARIZONA  
BLM  
Date  
Stamp

The general course of this claim is NORTH-SOUTH and it is situated in

Maricopa County, Arizona.

This claim is 1320 feet in length and 660 feet in width. This claim runs from the

location monument on which this location notice is posted approximately 10 feet in a SOUTH

direction to the SOUTH end line and 1310 feet in a NORTH direction to the NORTH end line.

This claim is marked by four monuments, one at each corner of the claim.

The location monument on which this notice is posted is situated within Section 26, Township

6 N, Range 6 W, Gila Salt River Base and Meridian, Arizona. This claim encompasses

portions of the following legal subdivision(s) if located by legal subdivision or the following quarter section (s),

section (s), Township (s) and Range (s) E<sup>1</sup>/<sub>2</sub> SE<sup>1</sup>/<sub>4</sub> SW<sup>1</sup>/<sub>4</sub> S26 6N-6W

\_\_\_\_\_, Gila Salt River Base and Meridian, Arizona.

The locality of this claim with reference to some natural object or permanent monument and additional information (if any) concerning its locality are as follows: 10' S & 1650' W to NW 35

CORNER SECTION MONUMENT

DATED AND POSTED on the ground this 7<sup>th</sup> day of September, 2019.

LOCATOR (s) Brian Cullen

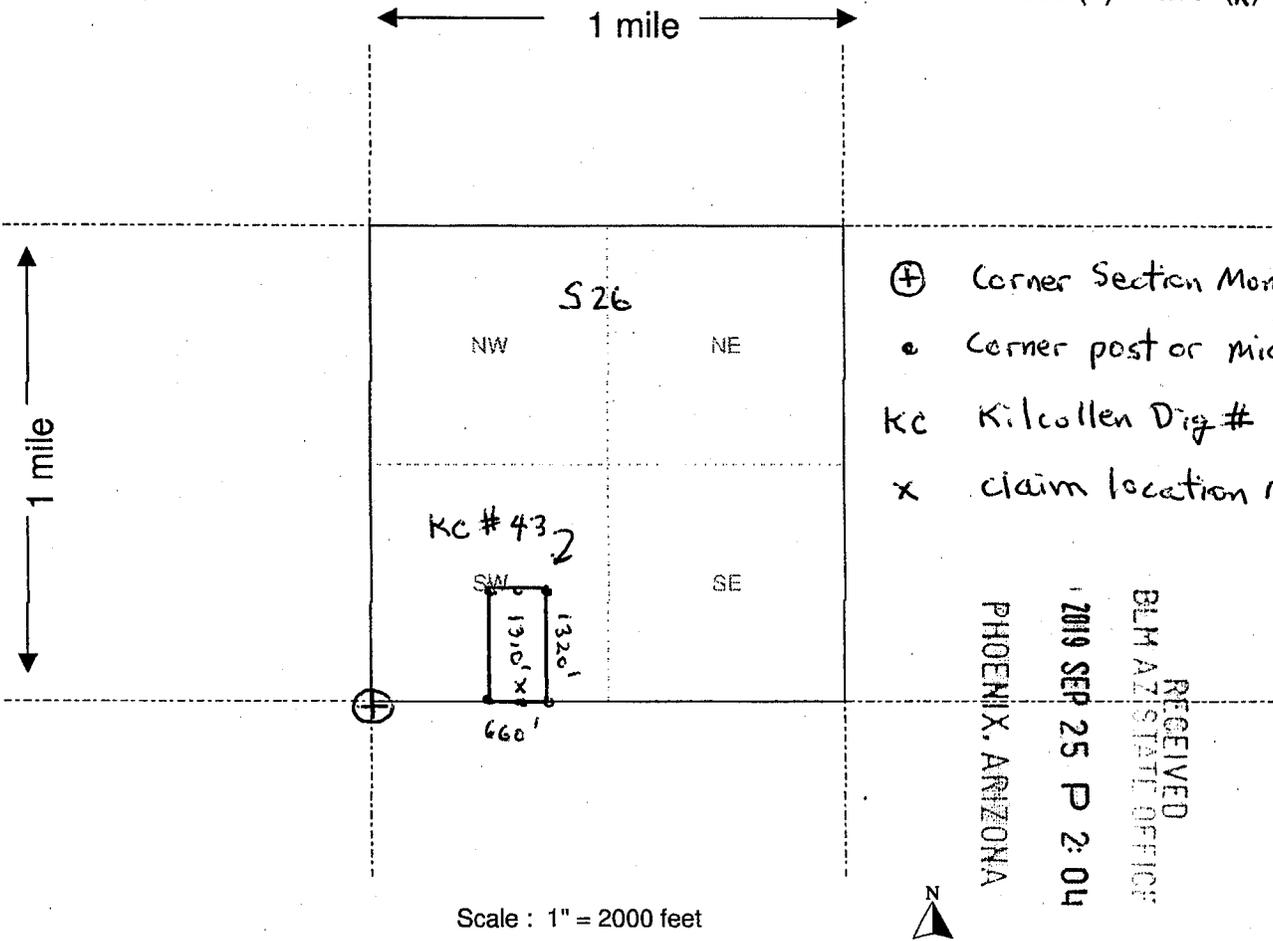
Form MCF102  
Revised July 2005

This form is available from the Arizona Department of Mines & Mineral Resources and may be reproduced.

AMC457106

**MINING CLAIM MAP**

Lode ( ) Placer (x)



Scale : 1" = 2000 feet

1. The above map depicts the Kilcollen Dig # 43 mining claim, which is located in Section (s) 26, Township 6 N, Range 6 W, Gila and Salt River Base and Meridian, Mari cop a County, Arizona.
2. The type of corner and location monuments used are as follows: 2" x 2" x 4' wood post
3. The bearings and distances in degrees and feet between claim corners are as depicted on the map.

Form MCF100a  
Revised July 2005

This form is available from the Arizona Department of Mines & Mineral Resources and may be reproduced.

ANCL457106

**LOCATION NOTICE FOR LODE MINING CLAIM**

NOTICE IS HEREBY GIVEN that the Kilcullen Dig # 42  
\_\_\_\_\_ lode mining claim has been located  
by BRIAN CULLEN whose current mailing  
address is 36116 N. 367<sup>TH</sup> Ave  
Wickenburg AZ 85390

BLM  
Date  
Stamp  
2019 SEP 25 P 2:04  
PHOENIX, ARIZONA

RECEIVED  
BLM AT STAMPS


The general course of this claim is EAST - WEST and it is situated in MARICOPA  
County, Arizona. This claim is 1500 feet in length and 600 feet in width. This claim runs  
from the location monument on which this location notice is posted approximately 1500 feet in a  
EAST direction to the EAST end line and 600 feet in a SOUTH direction to the  
SOUTH end line. This claim is marked by six monuments, one at each corner and one at the center of each  
end line of the claim.

The location monument on which this notice is posted is situated within Section 23, Township 6  
N, Range 6 W, Gila Salt River Base and Meridian, Arizona and this claim encompasses portions  
of the following quarter section (s), section (s), Township (s) and Range (s) NE & SE 1/4 S23  
6N-6W

Gila Salt River Base and Meridian, Arizona.

The locality of this claim with reference to some natural object or permanent monument and additional information  
(if any) concerning its locality are as follows: 2080' N OF CLAIM NW CORNER  
LOCATION MONUMENT THEN 2280' E TO THE S23 NE CORNER  
SECTION MONUMENT

DATED AND POSTED on the ground this 7<sup>th</sup> day of September, 20 19.

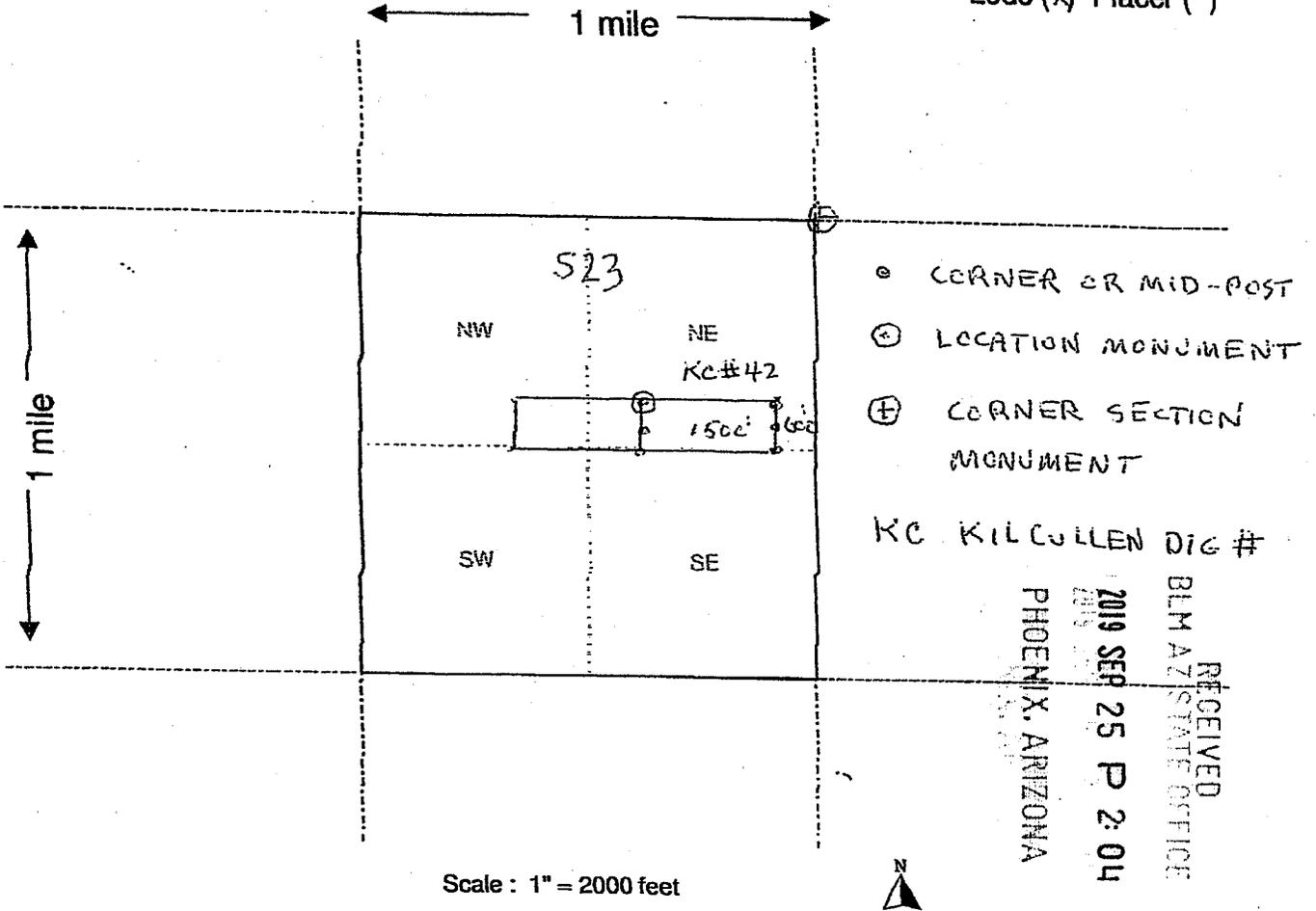
LOCATOR (s) BRIAN CULLEN 

Form MCF100  
Revised July 2005

ARC457107

**MINING CLAIM MAP**

Lode (x) Placer ( )



Scale : 1" = 2000 feet

RECEIVED  
BLM ARIZONA STATE OFFICE  
2019 SEP 25 P 2:04  
PHOENIX, ARIZONA

1. The above map depicts the Kilcullen Dig #42 mining claim, which is located in Section (s) 23, Township 6 N, Range 6 W, Gila and Salt River Base and Meridian, MARICOPA County, Arizona.

2. The type of corner and location monuments used are as follows: CLEARLY MARKED AS LOCATION MONUMENT @ BY SIX 2" X 2" X 4' WOOD POST AT CORNERS AND MID END LINE

3. The bearings and distances in degrees and feet between claim corners are as depicted on the map.

Form MCF100a  
Revised July 2005

This form is available from the Arizona Department of Mines & Mineral Resources and may be reproduced.

AMC457107

**LOCATION NOTICE FOR LODE MINING CLAIM**

NOTICE IS HEREBY GIVEN that the KILCULLEN DIG # 41  
\_\_\_\_\_ lode mining claim has been located  
by BRIAN CULLEN whose current mailing  
address is 36116 N. 367TH Ave  
Wickenburg AZ 85390

BLM  
Date  
Stamp  
2019 SEP 25 P 2:04  
PHOENIX, ARIZONA


RECEIVED  
BLM ARIZONA STATE OFFICE

The general course of this claim is EAST - WEST and it is situated in MAAICOPA  
County, Arizona. This claim is 1500 feet in length and 600 feet in width. This claim runs  
from the location monument on which this location notice is posted approximately 1500 feet in a  
WEST direction to the WEST end line and 600 feet in a SOUTH direction to the  
SOUTH end line. This claim is marked by six monuments, one at each corner and one at the center of each  
end line of the claim.

The location monument on which this notice is posted is situated within Section 23, Township 6  
N, Range 6 W, Gila Salt River Base and Meridian, Arizona and this claim encompasses portions  
of the following quarter section (s), section (s), Township (s) and Range (s) NW, NE, SW & SE 1/4  
of S23 6N-6W

Gila Salt River Base and Meridian, Arizona.

The locality of this claim with reference to some natural object or permanent monument and additional information  
(if any) concerning its locality are as follows: 2080' N OF CLAIM NE CORNER LOCATION  
MONUMENT THEN 2280' E TO THE S23 NE CORNER SECTION  
MONUMENT

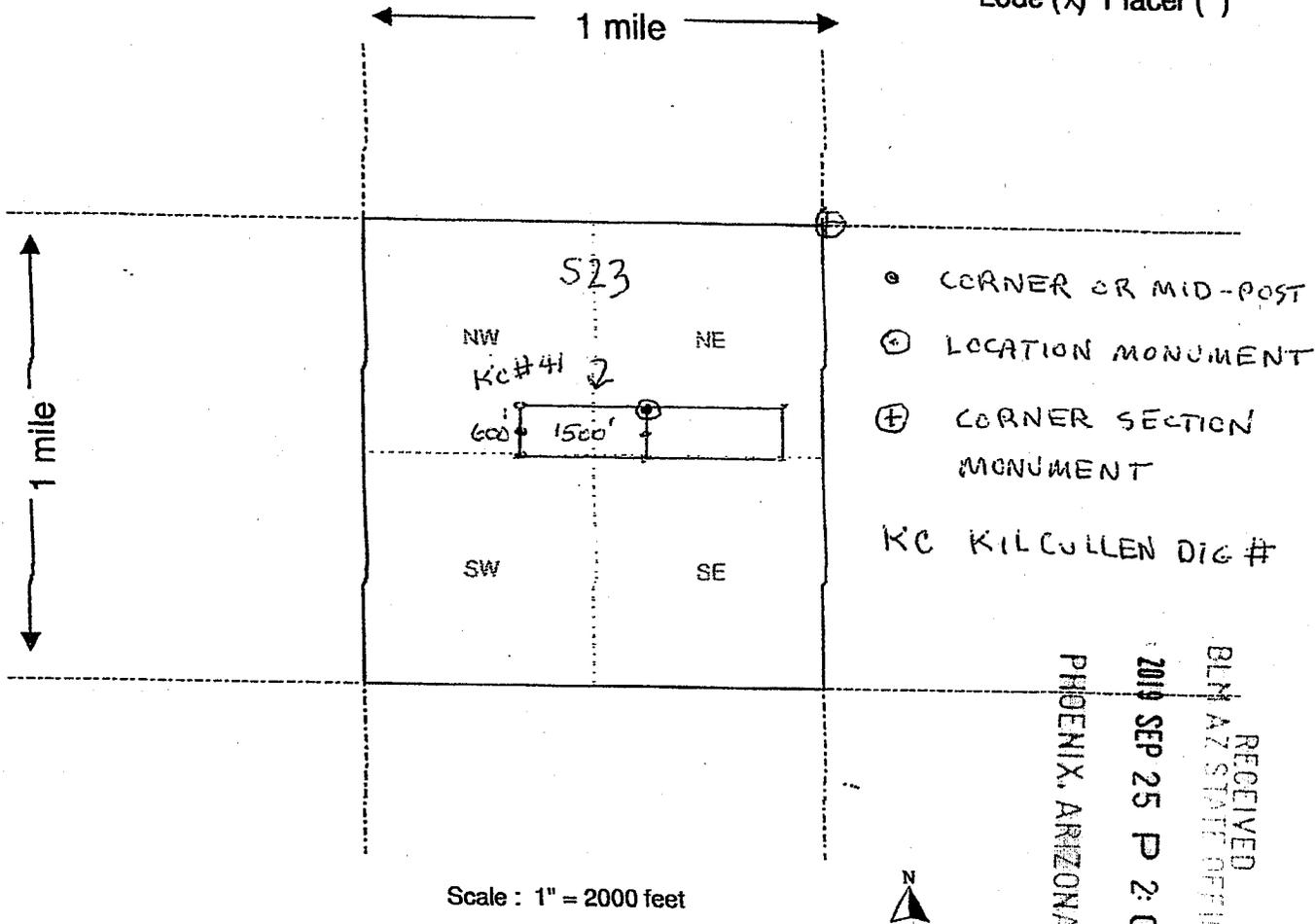
DATED AND POSTED on the ground this 7<sup>th</sup> day of September, 2019.  
LOCATOR (s) BRIAN CULLEN 

Form MCF100  
Revised July 2005

AMC457108

**MINING CLAIM MAP**

Lode (x) Placer ( )



- CORNER OR MID-POST
  - ⊙ LOCATION MONUMENT
  - ⊕ CORNER SECTION MONUMENT
- KC KILCULLEN DIG #

RECEIVED  
 BLN AZ STATE OFFICE  
 2019 SEP 25 P 2:04  
 PHOENIX, ARIZONA

Scale : 1" = 2000 feet

1. The above map depicts the Kilcullen Dig #41 mining claim, which is located in Section (23)  
23, Township 6 N, Range 6 W, Gila and Salt River Base and Meridian,  
MARICOPA County, Arizona.

2. The type of corner and location monuments used are as follows: CLEARLY MARKED AS LOCATION MONUMENT ⊙ BY SIX 2" X 2" X 4" WOOD POST AT CORNERS AND MID END LINE

3. The bearings and distances in degrees and feet between claim corners are as depicted on the map.

Form MCF100a  
 Revised July 2005

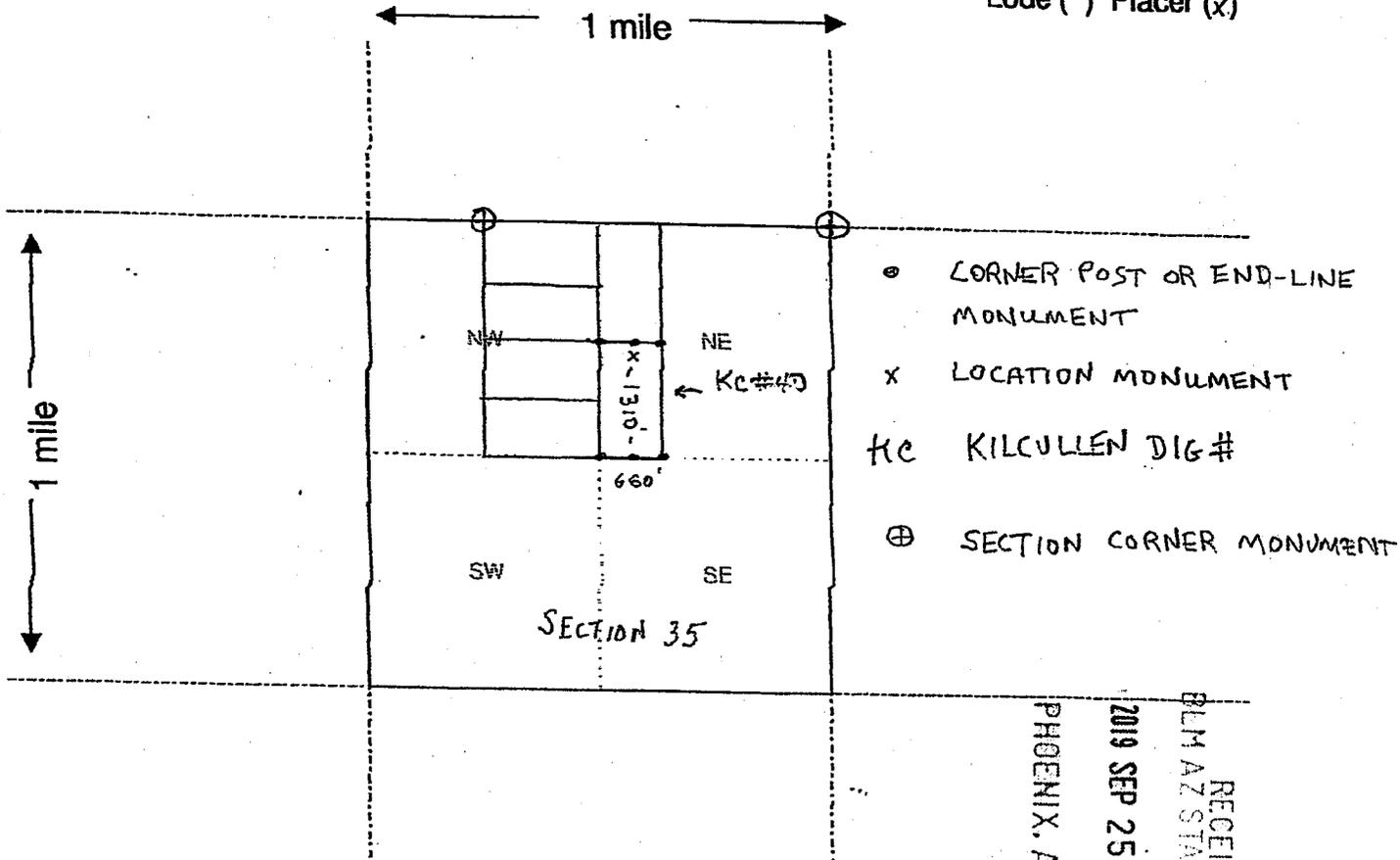
This form is available from the Arizona Department of Mines & Mineral Resources and may be reproduced.

AMC457108



**MINING CLAIM MAP**

Lode ( ) Placer (x)



Scale : 1" = 2000 feet

RECEIVED  
BLM AZ STATE OFFICE  
2019 SEP 25 P 2:09  
PHOENIX, ARIZONA

AMC 457169

1. The above map depicts the KILCULLEN DIG # 40 mining claim, which is located in Section (s) 35, Township 6 N, Range 6 W, Gila and Salt River Base and Meridian, MARICOPA County, Arizona.

2. The type of corner and location monuments used are as follows: CLEARLY MARKED X AS LOCATION MONUMENT AND SIX 2"X2"X4' WOOD POSTS; AT EACH CORNER AND EACH MID END-

3. The bearings and distances in degrees and feet between claim corners are as depicted on the map.

Form MCF100a  
Revised July 2005

This form is available from the Arizona Department of Mines & Mineral Resources and may be reproduced.

**LOCATION NOTICE FOR PLACER MINING CLAIM**

NOTICE IS HEREBY GIVEN that the KILCULLEN DIG #39  
\_\_\_\_\_ placer mining claim has been located by  
BRIAN CULLEN whose current mailing  
address is 36116 N. 367<sup>TH</sup> Ave  
Wickenburg AZ 85390


BLM  
Date  
Stamp  
2019 SEP 25 P 2:05  
PHOENIX, ARIZONA  
RECEIVED  
BLM AZ STATE OFFICE

The general course of this claim is NORTH-SOUTH and it is situated in  
MARICOPA County, Arizona.

This claim is 1320 feet in length and 660 feet in width. This claim runs from the  
location monument on which this location notice is posted approximately 1310 feet in a NORTH  
direction to the NORTH end line and 10 feet in a SOUTH direction to the SOUTH end line.  
This claim is marked by four monuments, one at each corner of the claim.

The location monument on which this notice is posted is situated within Section 35, Township  
6 N, Range 6 W, Gila Salt River Base and Meridian, Arizona. This claim encompasses  
portions of the following legal subdivision(s) if located by legal subdivision or the following quarter section (s),  
section (s), Township (s) and Range (s) W1/2 NW1/4 NE1/4 S35 6N-6W  
\_\_\_\_\_, Gila Salt River Base and Meridian, Arizona.

The locality of this claim with reference to some natural object or permanent monument and additional  
information (if any) concerning its locality are as follows: FROM THE LOCATION MONUMENT  
THEN 1310' NORTH THEN 2310' EAST TO THE NE SECTION 35  
MONUMENT

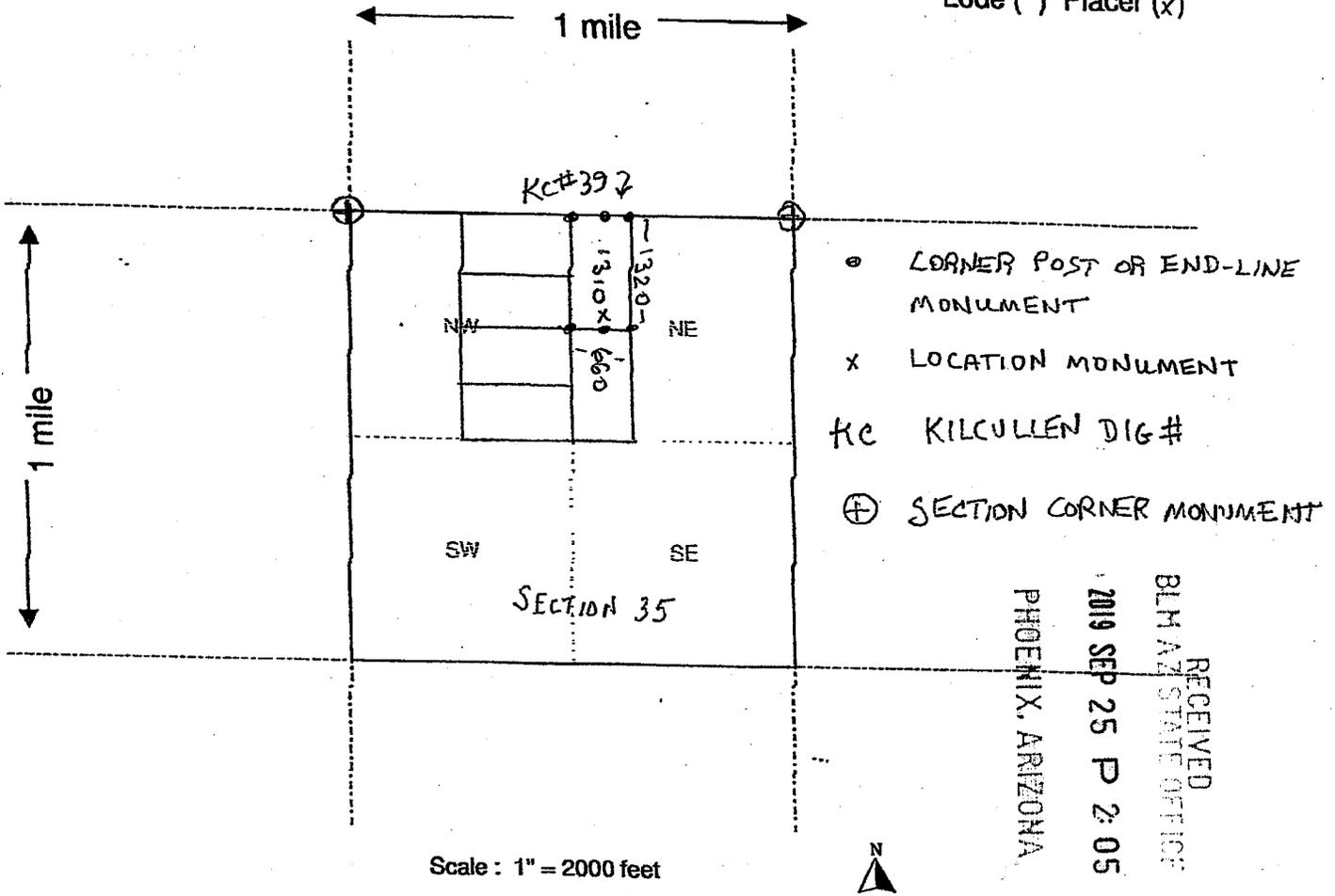
DATED AND POSTED on the ground this 7<sup>th</sup> day of September, 2019.  
LOCATOR (s) BRIAN CULLEN x 

Form MCF102  
Revised July 2005

AMC457110

**MINING CLAIM MAP**

Lode ( ) Placer (x)



RECEIVED  
BLH AZ STATE OFFICE  
2019 SEP 25 P 2:05  
PHOENIX, ARIZONA

Scale : 1" = 2000 feet

1. The above map depicts the KILCULLEN DIG # 39 mining claim, which is located in Section (s) 35, Township 6 N, Range 6 W, Gila and Salt River Base and Meridian, MARICOPA County, Arizona.

2. The type of corner and location monuments used are as follows: CLEARLY MARKED X AS LOCATION MONUMENT AND SIX 2"X2"X 4' WOOD POSTS; AT EACH CORNER AND EACH MID END-LINE.

3. The bearings and distances in degrees and feet between claim corners are as depicted on the map.

Form MCF100a  
Revised July 2005

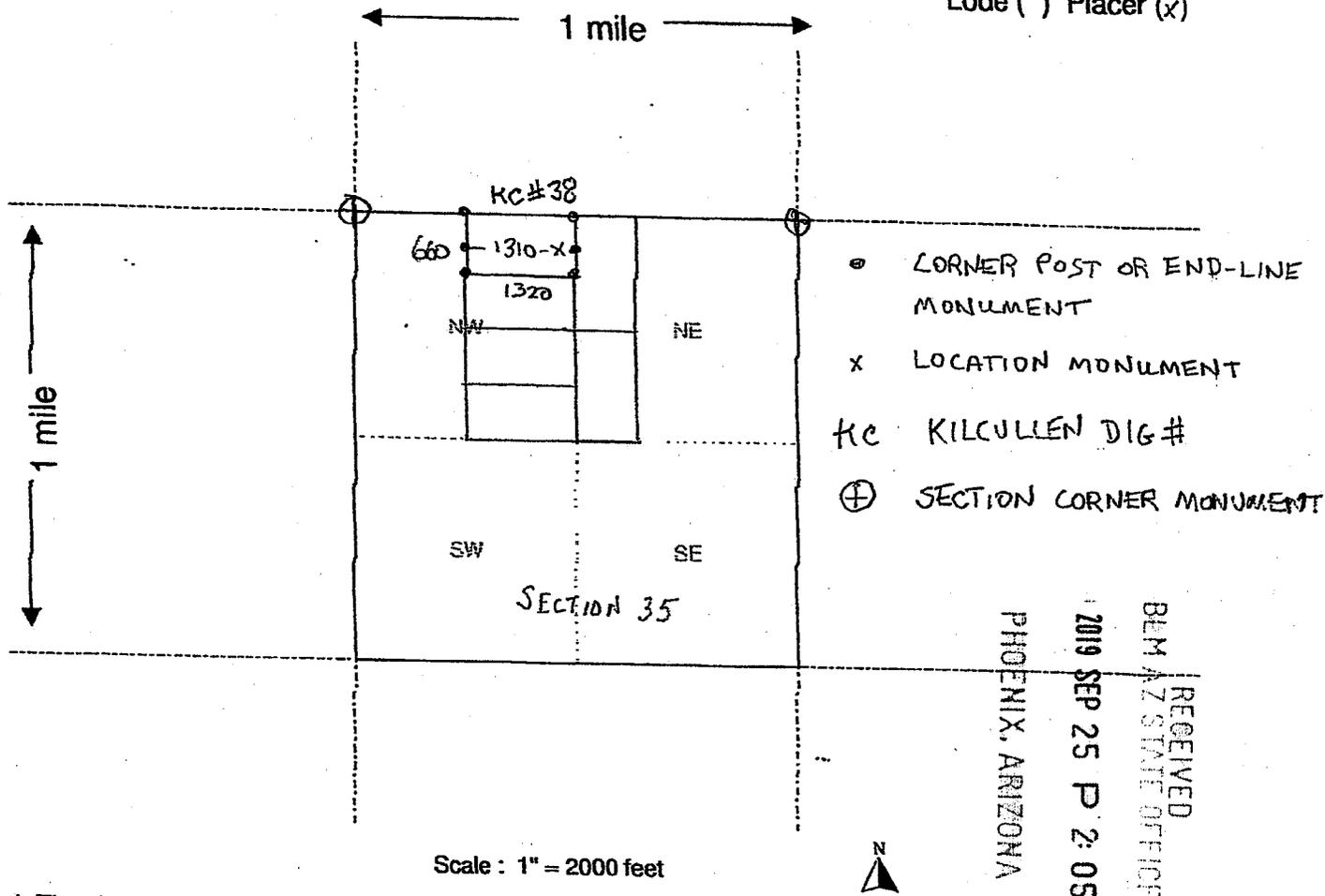
This form is available from the Arizona Department of Mines & Mineral Resources and may be reproduced.

ANC457110



**MINING CLAIM MAP**

Lode ( ) Placer (x)



RECEIVED  
 BLM AZ STATE OFFICE  
 2019 SEP 25 P 2:05  
 PHOENIX, ARIZONA

Scale : 1" = 2000 feet

1. The above map depicts the KILCULLEN DIG #38 mining claim, which is located in Section (s) 35, Township 6 N, Range 6 W, Gila and Salt River Base and Meridian, MARICOPA County, Arizona.

2. The type of corner and location monuments used are as follows: CLEARLY MARKED X AS LOCATION MONUMENT AND SIX 2"X2"X4' WOOD POSTS; AT EACH CORNER AND EACH MID END-LINE.

3. The bearings and distances in degrees and feet between claim corners are as depicted on the map.

Form MCF100a  
 Revised July 2005

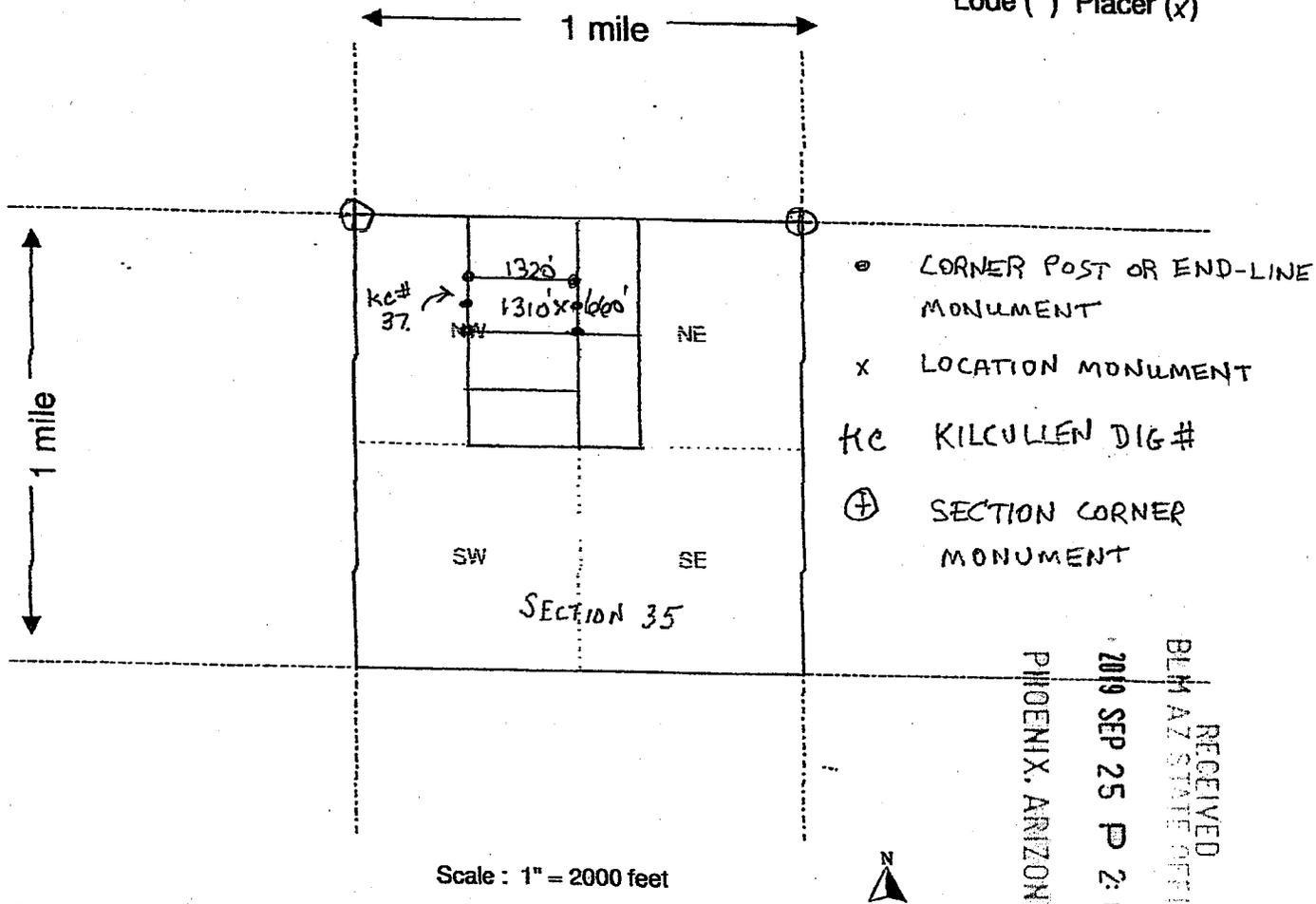
This form is available from the Arizona Department of Mines & Mineral Resources and may be reproduced.

ANCU57111



**MINING CLAIM MAP**

Lode ( ) Placer (x)



RECEIVED  
BLM AZ STATE OFFICE  
2019 SEP 25 P 2:0  
PHOENIX, ARIZONA

AMC457112

1. The above map depicts the KILCULLEN DIG #37 mining claim, which is located in Section (3) 35, Township 6 N, Range 6 W, Gila and Salt River Base and Meridian, MARICOPA County, Arizona.
2. The type of corner and location monuments used are as follows: CLEARLY MARKED X AS LOCATION MONUMENT AND SIX 2" X 2" X 4' WOOD POSTS; AT EACH CORNER AND EACH MID END-LINE.
3. The bearings and distances in degrees and feet between claim corners are as depicted on the map.

Form MCF100a  
Revised July 2005

This form is available from the Arizona Department of Mines & Mineral Resources and may be reproduced.

**LOCATION NOTICE FOR PLACER MINING CLAIM**

NOTICE IS HEREBY GIVEN that the KILCULLEN DIG #36  
\_\_\_\_\_ placer mining claim has been located by  
BRIAN CULLEN whose current mailing  
address is 36116 N. 367<sup>TH</sup> AVE  
Wickenburg AZ 85390


RECEIVED  
BLM AZ STAFF OFFICE  
2019 SEP 25 P 2:05  
PHOENIX, ARIZONA  
BLM  
Date  
Stamp

The general course of this claim is \_\_\_\_\_ and it is situated in  
MARICOPA County, Arizona.

This claim is 1320 feet in length and 660 feet in width. This claim runs from the  
location monument on which this location notice is posted approximately 1310 feet in a WEST  
direction to the WEST end line and 10 feet in a EAST direction to the EAST end line.  
This claim is marked by four monuments, one at each corner of the claim.

The location monument on which this notice is posted is situated within Section 35, Township  
6 N, Range 6 W, Gila Salt River Base and Meridian, Arizona. This claim encompasses  
portions of the following legal subdivision(s) if located by legal subdivision or the following quarter section (s),  
section (s), Township (s) and Range (s) N 1/2 SE 1/4 NW 1/4 S35 6N-6W  
\_\_\_\_\_, Gila Salt River Base and Meridian, Arizona.

The locality of this claim with reference to some natural object or permanent monument and additional  
information (if any) concerning its locality are as follows: FROM THE LOCATION MONUMENT  
2630' WEST THEN 1650' NORTH TO THE NW SECTION 35 MONUMENT  
6N-6W

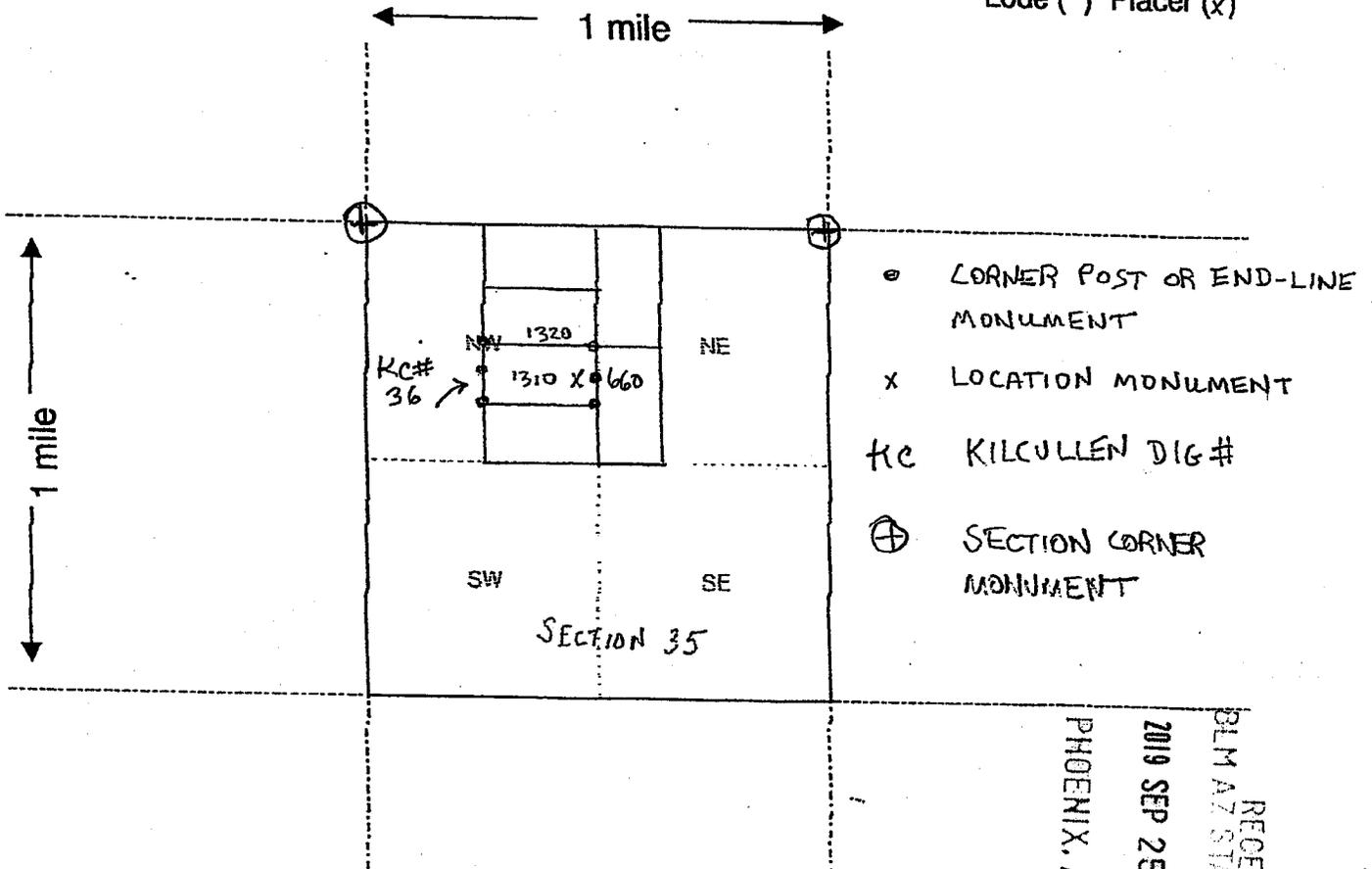
DATED AND POSTED on the ground this 7<sup>th</sup> day of September, 2019.  
LOCATOR (s) BRIAN CULLEN 

Form MCF102  
Revised July 2005

AMC457113

**MINING CLAIM MAP**

Lode ( ) Placer (x)



Scale : 1" = 2000 feet



RECEIVED  
 BLM AZ STATE OFFICE  
 2019 SEP 25 P 2:05  
 PHOENIX, ARIZONA

1. The above map depicts the KILCULLEN DIG # 36 mining claim, which is located in Section 35, Township 6 N, Range 6 W, Gila and Salt River Base and Meridian, MARICOPA County, Arizona.

2. The type of corner and location monuments used are as follows: CLEARLY MARKED X AS LOCATION MONUMENT AND SIX 2"X2"X4' WOOD POSTS; AT EACH CORNER AND EACH MID END-LINE.

3. The bearings and distances in degrees and feet between claim corners are as depicted on the map.

Form MCF100a  
 Revised July 2005

This form is available from the Arizona Department of Mines & Mineral Resources and may be reproduced.

AMC457113

**LOCATION NOTICE FOR PLACER MINING CLAIM**

NOTICE IS HEREBY GIVEN that the KILCULLEN DIG # 35  
\_\_\_\_\_ placer mining claim has been located by  
BRIAN CULLEN whose current mailing  
address is 36116 N. 367<sup>TH</sup> Ave  
Wickenburg AZ 85390

RECEIVED  
BLM AZ STATE OFFICE  
2019 SEP 25 P 2:09  
PHOENIX, ARIZONA  
BLM  
Date  
Stamp


The general course of this claim is EAST-WEST and it is situated in  
MAHICOPA County, Arizona.

This claim is 1320 feet in length and 660 feet in width. This claim runs from the  
location monument on which this location notice is posted approximately 1310 feet in a WEST  
direction to the WEST end line and 10 feet in a EAST direction to the EAST end line.

This claim is marked by four monuments, one at each corner of the claim.

The location monument on which this notice is posted is situated within Section 35, Township  
6 N, Range 6 W, Gila Salt River Base and Meridian, Arizona. This claim encompasses  
portions of the following legal subdivision(s) if located by legal subdivision or the following quarter section (s),  
section (s), Township (s) and Range (s) S 1/2 SE 1/4 NW 1/4 S35 6N 6W  
\_\_\_\_\_, Gila Salt River Base and Meridian, Arizona.

The locality of this claim with reference to some natural object or permanent monument and additional  
information (if any) concerning its locality are as follows: FROM THE LOCATION MONUMENT  
2630' WEST THEN 2310' NORTH TO THE NW SECTION 35 MONUMENT 6N 6W

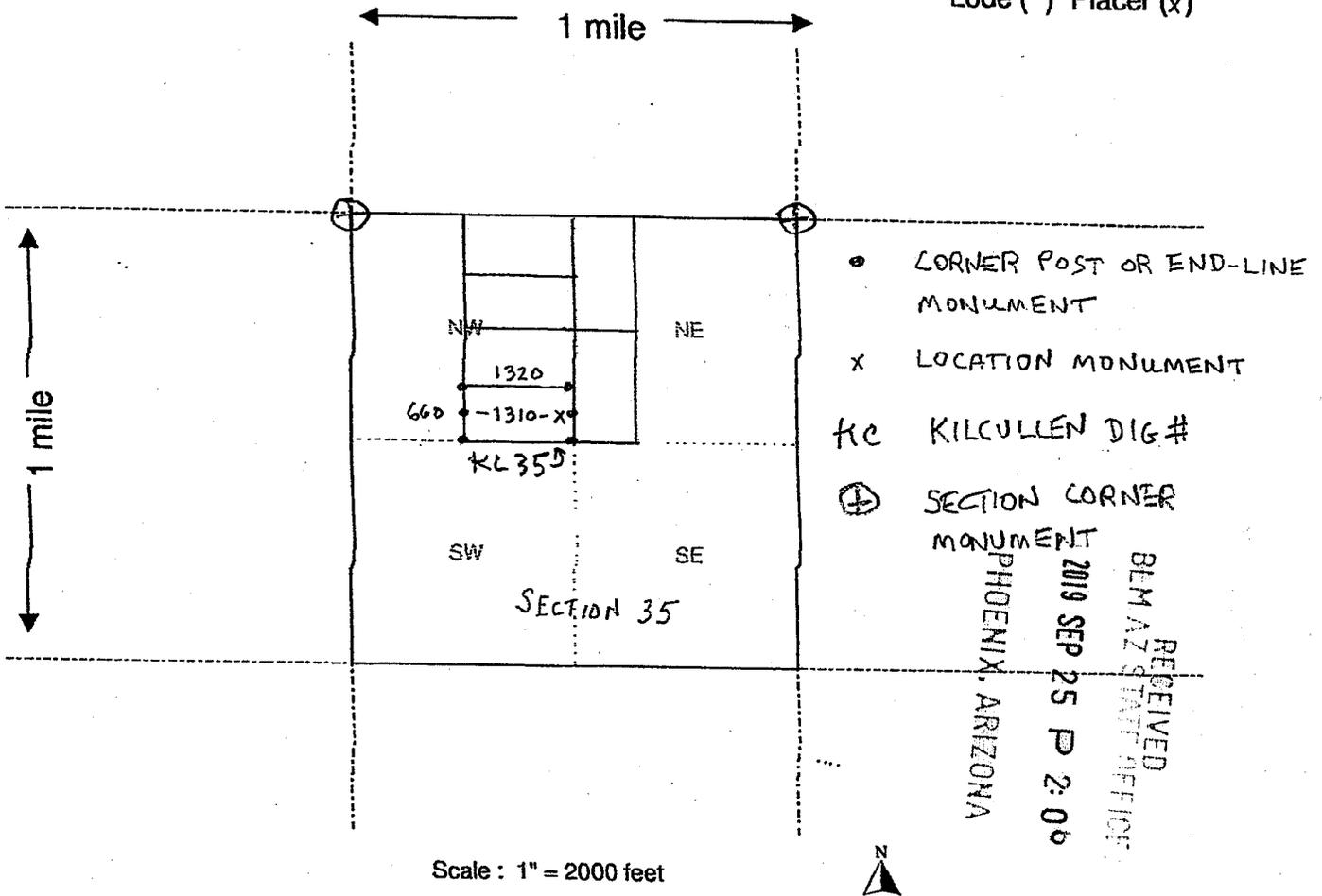
DATED AND POSTED on the ground this 7<sup>th</sup> day of September, 2019.  
LOCATOR (s) BRIAN CULLEN 

AMC457114

Form MCF102  
Revised July 2005

**MINING CLAIM MAP**

Lode ( ) Placer (x)



1. The above map depicts the KILCULLEN DIG # 35 mining claim, which is located in Section (s) 35, Township 6 N, Range 6 W, Gila and Salt River Base and Meridian, MARICOPA County, Arizona.

2. The type of corner and location monuments used are as follows: CLEARLY MARKED X AS LOCATION MONUMENT AND SIX 2"X2"X4' WOOD POSTS; AT EACH CORNER AND EACH MID END-LINE.

3. The bearings and distances in degrees and feet between claim corners are as depicted on the map.

Form MCF100a  
Revised July 2005

This form is available from the Arizona Department of Mines & Mineral Resources and may be reproduced.

AMC457114

**Date and Time Run:**  
10/8/2019 8:58:45 AM

Page 1 of 1

DEPARTMENT OF THE INTERIOR  
BUREAU OF LAND MANAGEMENT  
Case Recordation

**Geographic Report with Land**

Disposition is equal to **AUTHORIZED , CANCELLED , EXPIRED , PENDING , REJECTED , RELINQUISHED , WITHDRAWN**  
**and** Meridian Township Range Section is equal to **14 0060N 0060W 034 , 14 0060N 0060W 035 , 14 0060N 0060W 036 , 14 0060N 0060W 023 , 14 0060N 0060W 026**  
**and** Admin State is equal to **AZ**

NO WARRANTY IS MADE BY BLM  
FOR USE OF THE DATA FOR  
PURPOSES NOT INTENDED BY BLM

DEPARTMENT OF THE INTERIOR  
BUREAU OF LAND MANAGEMENT  
Case Recordation  
Geographic Report with Land

Admin State: AZ  
Geo State: AZ

Serial Number	Total Case Acres:	Casetype	Case Disp	Mer	Twp	Rng	Sec	Sur Type	Sur Nr	Suf	Subdivision	Act Pend
AZA 031779	1.000	293200	EXPIRED	14	0060N	0060W	023	ALIQ			ALL;	
AZA 035150	1.000	293200	PENDING					FF			PORTION OF;	
AZA 036481	3.000	380913	EXPIRED					ALIQ			NWSE;	Y
	3.000											


Serial Number	Total Case Acres:	Casetype	Case Disp	Mer	Twp	Rng	Sec	Sur Type	Sur Nr	Suf	Subdivision	Act Pend
AZA 031779	1.000	293200	EXPIRED	14	0060N	0060W	026	ALIQ			ALL;	
AZA 032607	1.000	293200	AUTHORIZED					FF			PORTION OF;	
AZA 035150	1.000	293200	PENDING					FF			PORTION OF;	

Serial Number	Total Case Acres:	Casetype	Case Disp	Mer	Twp	Rng	Sec	Sur Type	Sur Nr	Suf	Subdivision	Act Pend
AZA 031779	1.000	293200	EXPIRED	14	0060N	0060W	034	ALIQ			ALL;	
AZA 035150	1.000	293200	PENDING					FF			PORTION OF;	

Serial Number	Total Case Acres:	Casetype	Case Disp	Mer	Twp	Rng	Sec	Sur Type	Sur Nr	Suf	Subdivision	Act Pend
AZA 031779	1.000	293200	EXPIRED	14	0060N	0060W	035	ALIQ			ALL;	
AZA 033383	26.300	286203	AUTHORIZED					ALIQ			SESW,S2SE;	
AZA 03338301	39.450	280004	AUTHORIZED					ALIQ			SESW,S2SE;	
AZA 035150	1.000	293200	PENDING					FF			PORTION OF;	
AZA 036762	16,480.000	392001	PENDING					ALIQ			SE;	

Serial Number	Total Case Acres:	Casetype	Case Disp	Mer	Twp	Rng	Sec	Sur Type	Sur Nr	Suf	Subdivision	Act Pend
AZA 023351	1.000	282201	AUTHORIZED	14	0060N	0060W	036	FF		1	PART OF MS 4410;	
AZA 031779	1.000	293200	EXPIRED					ALIQ			ALL;	
AZA 033383	26.300	286203	AUTHORIZED					ALIQ			SWSW;	
	26.300							LOTS			11,12;	
AZA 03338301	39.450	280004	AUTHORIZED					ALIQ			SWSW;	
	39.450							LOTS			11,12;	
AZA 035150	1.000	293200	PENDING					FF			PORTION OF;	
AZA 035929	0.201	281001	AUTHORIZED					ALIQ			NESE;	





RECEIVED  
BLM AZ STATE OFFICE  
2019 SEP 25 P 2:06  
PHOENIX, ARIZONA

RT 276  
ST 22.3  
7 16:30  
D 6728  
09.24

ORIGIN ID: CVOA (541) 704-9020  
SHIPPING MANAGER  
C/O GOIN' POSTAL  
630 NW HICKORY ST  
SUITE 120  
ALBANY, OR 97321  
UNITED STATES US

SHIP DATE: 20SEP19  
ACTWGT: 0.50 LB MAN  
CAD: 0109695/CAFE3310

BILL SENDER

TO BLM

1 NORTH CENTRAL AVE  
STE 800  
PHOENIX AZ 85004

INVT: PO: REF: DEPT:




TUE - 24 SEP 4:30P  
\*\* 2DAY \*\*

TRK# 4931 7800 6728  
0201

CP ZSYA

DSR  
85004  
AZ - US PHX

Part # 156148-434 RTT EXP 12/19 \*\*



The World On

Envelope

For FedEx Express® Shipments Only

Align bottom of Peel and Stick Airbill or Pouch here.

555CL/2004/2552